AGENDA.

Ordinary Council Meeting

28 March 2023

Notice of Meeting

Mayor and Councillors

The next Ordinary Council Meeting of the City of South Perth Council will be held on Tuesday 28 March 2023 in the the City of South Perth Council Chamber, corner Sandgate Street and South Terrace, South Perth commencing at 6.00pm.

MAN ALI

MIKE BRADFORD CHIEF EXECUTIVE OFFICER

24 March 2023



Acknowledgement of Country

Kaartdjinin Nidja Nyungar Whadjuk Boodjar Koora Nidja Djining Noonakoort kaartdijin wangkiny, maam, gnarnk and boordier Nidja Whadjuk kura kura.

We acknowledge and pay our respects to the traditional custodians of this land, the Whadjuk people of the Noongar nation and their Elders past and present.

Our Guiding Values



Disclaimer

The City of South Perth disclaims any liability for any loss arising from any person or body relying on any statement, discussion, recommendation or decision made during this meeting.

Where an application for an approval, a licence or the like is discussed or determined during this meeting, the City warns that neither the applicant, nor any other person or body, should rely upon that discussion or determination until written notice of either an approval and the conditions which relate to it, or the refusal of the application has been issued by the City.



Contents

1.	DECI	ARATIO	ON OF OPENING / ANNOUNCEMENT OF VISITORS	5		
2.	DISC	SCLAIMER 5				
3.	ANN	NOUNCEMENTS FROM THE PRESIDING MEMBER 5				
4.	ATTE		CE CE	5		
	4.1	APOLO	DGIES	5		
	4.2	APPRO	OVED LEAVE OF ABSENCE	5		
5.	DECI	ARATIO	ONS OF INTEREST	5		
6.	PUB	LIC QUE	ESTION TIME	6		
	6.1	RESPO	ONSES TO PREVIOUS QUESTIONS TAKEN ON NOTICE	6		
	6.2	PUBLI	C QUESTION TIME: 28 MARCH 2023	6		
7.	CONFIRMATION OF MINUTES AND TABLING OF NOTES OF BRIEFINGS					
	7.1	ΜΙΝυτ	TES	6		
		7.1.1	Ordinary Council Meeting Held: 28 February 2023	6		
	7.2	CONC	EPT BRIEFINGS	7		
		7.2.1	Concept Briefings and Workshops	7		
		7.2.2	Council Agenda Briefing - 21 March 2023	8		
8.	PRES	SENTAT	IONS	8		
	8.1	PETITI	IONS	8		
		8.1.1	LPS7 - Support To Not Rezone No. 1 Waverley Street, South Perth	8		
	8.2	GIFTS	/ AWARDS PRESENTED TO COUNCIL	10		
	8.3	DEPUT	TATIONS	10		
9.	MET	HOD OF	DEALING WITH AGENDA BUSINESS	10		
10.	REPO	ORTS		11		
	10.1	STRAT	EGIC DIRECTION 1: COMMUNITY	11		
		10.1.1	Collier Park Village	11		
		10.1.2	Proposed Lease Agreement for the Collins Street Centre Playgroup (Inc.) located at the Collins Street Centre, Collins Street, South Perth	22		
	10.3	STRAT	EGIC DIRECTION 3: ENVIRONMENT (BUILT AND NATURAL)	26		
		10.3.1	Draft Local Planning Scheme No. 7 - Consideration of Submissions and Recommendation	26		



	10.4 STR	ATEGIC DIRECTION 4: LEADERSHIP	54
	10.4	.1 Listing of Payments February 2023	54
	10.4	.2 Monthly Financial Statements February 2023	57
	10.4	.3 Electors' General Meeting 2021/22	60
	10.5 MAT	TTERS REFERRED FROM COMMITTEE MEETINGS	62
	10.5	.1 Audit Register Progress Report Q2	62
	10.5	.2 Risk Management and Business Continuity Activity Report	65
	10.5	.4 Annual Review of Council Delegations	73
11.	APPLICAT	TONS FOR LEAVE OF ABSENCE	77
12.	MOTIONS	OF WHICH PREVIOUS NOTICE HAS BEEN GIVEN	77
13.	QUESTIO	NS FROM MEMBERS	77
	13.1 RES	PONSE TO PREVIOUS QUESTIONS FROM MEMBERS TAKEN ON	
	NOT	FICE	77
	13.2 QUE	ESTIONS FROM MEMBERS: 28 MARCH 2023	77
14.	NEW BUS	INESS OF AN URGENT NATURE INTRODUCED BY DECISION OF MEE	ETING77
15.	MEETING	CLOSED TO THE PUBLIC	78
	15.1 MAT	TTERS FOR WHICH THE MEETING MAY BE CLOSED	78
	15.1	.1 Councillor Code of Conduct - Matter 1	78
	15.1	.2 Councillor Code of Conduct - Matter 2	78
	15.1	.3 Information Systems Audit (External) Report	78
16.	CLOSURE		78
APP	ENDIX		79



Ordinary Council Meeting - Agenda

- 1. DECLARATION OF OPENING / ANNOUNCEMENT OF VISITORS
- 2. DISCLAIMER
- 3. ANNOUNCEMENTS FROM THE PRESIDING MEMBER

4. ATTENDANCE

4.1 APOLOGIES

4.2 APPROVED LEAVE OF ABSENCE

• Councillor Glenn Cridland for the period 14 March 2023 to 31 March 2023 inclusive.

5. DECLARATIONS OF INTEREST

- Mayor Greg Milner Financial, Proximity and Impartiality Interest in Item 10.3.1 as 'Local Planning Policy Scheme 7 affects the zoning or potential use of properties where persons or entities (that are closely associated or otherwise associated with me) either own the property, or have an estate or interest in the property. Those persons and entities include: not-for-profit entities that I have previously served on the boards of; not-for-profit entities and incorporated associations that I am the patron of; not-for-profit entities that my wife has previously served on the committee of; and persons who may have made donations to my election campaign in 2019.'
- Councillor Glenn Cridland Financial, Proximity and Impartiality Interest in Item 10.3.1 as 'changes to land use rules, density codings, development rights and requirements etc from TPS6 to LPS 7 may give rise to a financial gain, loss, benefit or detriment to me or a person that I am closely associated with. Changes to land use rules, density codings, development rights and requirements etc from TPS6 to LPS 7 will almost certainly affect land adjoining my land. Changes to land use rules, density codings, development rights and requirements etc from TPS6 to LPS 7 will affect my land and land owned by many persons known to me.'
- Councillor Nick Warland Financial (direct and indirect), Proximity and Impartiality Interest in Item 10.3.1 as 'broad consideration of the City's planning rules is likely to have a future financial impact on Como Ward Election donors. Broad consideration of the City's planning rules has the potential to have financial impact on the property owner of the house I currently reside at. Broad consideration of the City's planning rules is likely to impact the property I reside at and adjoining properties . Previous employment with the Property Council of Australia (until March 2022) included work for property developers, town planners and other

associated entities or professions, many of whom operate or have interest in property within the City.'

- Councillor Stephen Russell Financial, Proximity and Impartiality Interest in Item 10.3.1 as 'LPS7 includes my primary residence and properties of neighbours, friends, colleagues and acquaintances.'
- Councillor Jennifer Nevard Financial, Proximity and Impartiality Interest in Item 10.3.1 as 'this decision will impact my property at 195 Mill Point Rd South Perth. The decision will also impact landholding and rental charges and income for the following categories of residents and tenants: my neighbours, friends, colleagues and acquaintances, Moresby Ward constituents (as their elected representative) in the City of South Perth.'
- Councillor Ken Manolas Financial, Proximity and Impartiality Interest in Item 10.3.1 as 'a new Local Planning Scheme for the City of South Perth impacts upon the value and development potential of properties in the City of South Perth including my interest in unit 2/31 Coode Street, 193 Mill Point Road, 28 Victoria Street and, our neighbours' homes as well as the homes of family, friends, and acquaintances.'
- Councillor Mary Choy Financial, Proximity and Impartiality Interest in Item 10.3.1 as 'I, my immediate and extended family and close friends own multiple properties throughout the City of South Perth to which the draft Local Planning Scheme No.7 applies.'
- Councillor André Brender-A-Brandis Financial Interest in Item 10.3.1 as 'I own property and an interest in property in the City for which LSP7 may impact the commercial property values.'

6. PUBLIC QUESTION TIME

6.1 RESPONSES TO PREVIOUS QUESTIONS TAKEN ON NOTICE Nil.

6.2 PUBLIC QUESTION TIME: 28 MARCH 2023

7. CONFIRMATION OF MINUTES AND TABLING OF NOTES OF BRIEFINGS

7.1 MINUTES

7.1.1 Ordinary Council Meeting Held: 28 February 2023

Officer Recommendation

That the Minutes of the Ordinary Council Meeting held 28 February 2023 be taken as read and confirmed as a true and correct record.



7.2 CONCEPT BRIEFINGS

7.2.1 Concept Briefings and Workshops

Officers of the City/Consultants and invited third party guests provided Council with an overview of the following matters at Concept Briefings and Workshops:

Date	Subject	Attendees
7 March 2023	Safe Active Streets	Mayor Greg Milner and Councillors Glenn Cridland, Nick Warland, Blake D'Souza, André Brender-A-Brandis, Jennifer Nevard, Stephen Russell, Mary Choy.
7 March 2023	Urban 95	Mayor Greg Milner and Councillors Glenn Cridland, Nick Warland, Blake D'Souza, André Brender-A-Brandis, Jennifer Nevard, Stephen Russell, Mary Choy.
7 March 2023	Collier Park Village Briefing	Mayor Greg Milner and Councillors Glenn Cridland, Nick Warland, Blake D'Souza, André Brender-A-Brandis, Jennifer Nevard, Stephen Russell, Mary Choy.
8 March 2023	Budget Workshop 1	Councillors Glenn Cridland, Nick Warland, Blake D'Souza, André Brender-A-Brandis, Jennifer Nevard, Mary Choy.
14 March 2023	RAF Briefing	Mayor Greg Milner and Councillors Nick Warland, Blake D'Souza, André Brender-A-Brandis, Stephen Russell, Mary Choy, Ken Manolas.
15 March 2023	RAF Briefing	Mayor Greg Milner and Councillors Nick Warland, André Brender-A-Brandis, Stephen Russell, Mary Choy, Ken Manolas.
20 March 2023	RAF Briefing	Mayor Greg Milner and Councillors Nick Warland, André Brender-A-Brandis, Jennifer Nevard, Stephen Russell, Mary Choy, Ken Manolas.

Attachments

Nil.

7.2.2 Council Agenda Briefing - 21 March 2023

Officers of the City presented background information and answered questions on Items to be considered at the March Ordinary Council Meeting at the Council Agenda Briefing held 21 March 2023

Attachments

7.2.2 (a): Briefing Notes

Officer Recommendation

That Council notes the following Council Briefings/Workshops were held:

- 7.2.1 Concept Briefings and Workshops
- 7.2.2 Council Agenda Briefing 21 March 2023

8. **PRESENTATIONS**

8.1 PETITIONS

8.1.1 LPS7 - Support To Not Rezone No. 1 Waverley Street, South Perth

The following petition was received from Mr Simon Stewert-Dawkins of Waverley Street, South Perth together with 46 verified signatures in accordance with Clause 6.9 of the City of South Perth Standing Orders Local Law 2007.

The text of the petition reads:

We the undersigned electors of the City of South Perth request:

- 1. Council does not support the modified Draft Town Planning Scheme No.7 and associated map to rezone No. 1 Waverley Street South Perth from R15 single residential to R50 Mixed Use within the "Neighbourhood Centre" planning scheme definition;
- 2. Council amend the modified Draft Town Planning Scheme No.7, associated maps and reinstate the current R15 single residential zoning for No. 1 Waverley Street South Perth and retain the R15 zoning for all of the lots in Waverley Street, South Perth to ensure that the amenity and character of the street are maintained;
- *3. Council does not use LPS7 Clause 32 & Clause 34 or another future planning instrument to vary the R15 single residential zoning for No.1 Waverley Street, South Perth;*
- 4. Council amend the modified Draft Town Planning Scheme No.7, associated maps for No. 83 Angelo Street, South Perth and No. 85 Angelo Street, South Perth from R80 (4 Story) and reinstate the R50 (3 Story) development height and that all future service vehicles and residential vehicle access to be via the rear laneway, to ensure the Waverley Street amenity and character is maintained; and
- *5. Council does not use LPS7 Clause 32 & Clause 34 or another future planning instrument to vary the R50 zoning for No. 83 Angelo Street, and No. 85 Angelo Street, South Perth.*



For the following reasons:

- *a)* The 28 July 2020, City of South Perth Ordinary Council Meeting report states that "Waverley Street has been assessed as exhibiting a good level of single residential character". As part of the July 2020 Ordinary Council Meeting, Council amended the draft Local Planning Scheme to maintain the R15 "Single Residential" zoning for all lots in Waverley Street;
- *b)* The advertised (31 August 2022 to 29 November 2022) and adopted Draft Local Planning Scheme No. 7 (LPS 7) illustrated that No. 1 Waverley Street is zoned R15, along with all other properties in Waverley Street;
- c) The March 2023, Schedule of Submission No. 441 (page 84) submitted from the future developer of No. 1 Waverley Street, 83 Angelo Street and 85 Angelo Street, South Perth, states that currently 1 Waverley Street is zoned R 15 as is all of Waverley Street;
- *d)* The owner/developer submission No. 441 requests that all land within the 200m walkable catchment of the activity centre be increased to Residential R30;
- *e)* The City of South Perth map showing the Waverley Street lots below illustrates that if Council applied the 200metre walkable catchment, the residential properties from No. 1-28 Waverley Street could potentially be increased in density;
- f) The "Modified Local Planning Scheme No. 7 Map" (LPS7) tabled in the March 2023 Ordinary Council Meeting agenda has applied an ad-hoc approach and only increased the zoning for No. 1 Waverley St to "R50";
- *g)* Number 1 Waverley Street lot is currently a buffer between the Commercial Activity and associated noise from the Angelo Shopping Precinct;
- h) The March 2023, "Modified Local Planning Scheme No. 7 proposal to increase density and mixed-use at No. 1 Waverley Street will adversely impact the character, amenity, liveability and property value of the adjacent single residential property, which will in turn, adversely impact the character of Waverley Street. To better address Submission No. 441 concerns regarding the transition from R80 (4 Story) it is suggested that No. 83 and No. 85 Angelo Street be zoned R50 (3 Story) development sites;
- *i)* If No. 85 and No 83 Angelo Street were 3 Story development sites this would provide a far better transition into the Angelo Street shopping precinct and would be in keeping with R50 lots on the east side of the Waverley Street intersection;
- *j)* No. 1 Waverley Street should therefore continue to be retained as R15 (2 Story residential only), which is consistent with the rest of Waverley Street and consistent with the 2020 Council direction and ensure that the building height and mass are appropriate;
- *k)* If the owner/developer of No, 1 Waverley street is permitted to build a 3 Story "Mixed Use" development, on the north side of No. 3 Waverley Street, 25% of the solstice winter sunlight will not access the adjacent



single residential lot, it will harm the enjoyment of the adjacent outdoor space, adversely impact the single residential property value and the mixed-use development will generate nuisances detrimental to the amenity of a single residential street. It is also likely that the current traffic congestion and parking issues will be exacerbated, as a result it will adversely impact the amenity of the single residential character of the locality;

- It should also be noted that between No. 1 Waverley street and No. 83 to No. 85 Angelo Street, a deep sewer is located and a sewer easement over these lots exists. Should a "Mixed Use" zoning be approved for No. 1 Waverley Street, it will impact the built form and may require a future building to be pushed as close as possible to No.3 Waverley Street property boundary, which would again adversely impact No. 3 Waverley Street property; and
- *m)* The March 2023 Ordinary Council Meeting agenda states that dwelling yield analysis has been undertaken on draft LPS 7 to ensure the City will meet its minimum dwelling targets. Therefore it is requested that No.1 Waverley Street property remain as R15 single residential lot and Council does not use its discretion to apply LPS7 Clause 32 & Clause 34 or other means to alter the R Code.

The petition was received at the Council Agenda Briefing held 21 March 2023 from Mr Simon Stewert-Dawkins of Waverley Street, South Perth. The petition has been considered by Officer's in Item 10.3.1 Draft Local Planning Scheme No. 7 - Consideration of Submissions and Recommendation.

8.2 GIFTS / AWARDS PRESENTED TO COUNCIL

Nil.

8.3 **DEPUTATIONS**

Deputations were heard at the Council Agenda Briefing held 21 March 2023.

9. METHOD OF DEALING WITH AGENDA BUSINESS



10. **REPORTS**

10.1 STRATEGIC DIRECTION 1: COMMUNITY

10.1.1 Collier Park Village

File Ref:D-23-11314Author(s):Vicki Lummer, Director Development and Community ServicesReporting Officer(s):Mike Bradford, Chief Executive Officer

Summary

Collier Park Village has been owned and operated by the City since 1986. Over the past 30 years, community expectations and the standards for retirement living have changed and the needs of older people in retirement living have become more complex. The City is committed to improving and enhancing the services and amenities available to the residents of Collier Park Village and wants to support Village residents to 'age in place'. However, the City lacks the expertise and financial capacity to make significant improvements to the Village and provide the right mix of accommodation and services to deliver contemporary standards of retirement living.

Due to the age of the asset and the current operating model, Collier Park Village has been operating at a significant financial loss over recent years. Such losses are not sustainable for the long term.

This report outlines the options available to Council regarding Collier Park Village.

Officer Recommendation

That Council approves the Chief Executive Officer to commence a "Request for Proposal" process for Collier Park Village consistent with the framework outlined in this report.

Background

The City currently owns and operates Collier Park Village (CPV) in Morrison Street, Como, a retirement village of 169 two bedroom – one bathroom independent living units (ILU) and an associated community centre. CPV commenced construction in 1986 and was built in stages with completion in 1995. The site also contains the former 40 bed (aged care) hostel building (which closed in 2014), gazebos, BBQ areas, carparks, caravan bays and extensive landscaped gardens. CPV is operated in accordance with the *Retirement Villages Act 1992 (WA)*.

The Village is home to 194 residents (February 2023). Village residents live independently in their units and more than half of residents receive some form of care in the home (such as Commonwealth Home Support Program or Commonwealth Government Home Care Packages) to support independent living.

The City provides a range of amenities to Village residents such as facilities within the community centre to conduct social functions and activities as well as maintenance of pathways and extensive common gardens.



Services to facilitate independent living such as home support, transport to medical providers or social activities and medical care are delivered by external providers or through Commonwealth Government Home Care Packages or the Commonwealth Home Support Program.

The City provides space for visiting medical professionals at the community centre and facilitates programs to promote healthy ageing and intergenerational activities in partnership with external service providers and educational institutions. A hairdresser also holds a lease on site to provide services to the CPV residents.

An elected Residents' Committee consults with the administration of the City on behalf of residents about the day to day running of the retirement village and any issues or proposals raised by the residents. Various other resident groups work collaboratively to provide a range of activities, such as yoga, mah-jong, line dancing and carpet bowls.

Resident's Rights and Lease arrangements

The rights of CPV Residents are enshrined in legislation and set out in the *Retirement Villages Act 1992*, Retirement Villages Regulations and associated Fair Trading (Retirement Villages) Code.

Entrance requirements for CPV are to be 55 years of age or over and provision of a medical certificate stating the resident's capacity to live independently. The City does not give preferential treatment to City residents or family members of existing residents.

There are two types of tenure in CPV: Lease for Life and Short Term Lease. Lease for Life residents pay an upfront fee in exchange for a 40 year lease on the terms contained within the Agreement at the time of signing. The right of residents to remain in their homes for the full term of 40 years (and are capable to do so) is set out in the *Retirement Villages Act 1992*.

In 2009, it became apparent that the older units were no longer meeting the expectations of the market. It became increasingly difficult to fill these units with Lease for Life residents and the City commenced Short Term Leases for a fixed period of 12 months. Short Term Leases are made in accordance with the *Retirement Villages Act 1992*, Retirement Villages Regulations and Code.

For residents with a short term lease, a Deed of Variation is generally offered at the end of the 12 month period, subject to both parties being willing to continue. The Deed of Variation is for a fixed period of 12 months. Most residents with a short term lease opt to sign the Deed of Variation. There is continued demand for short term leases.

The cost of entrance to the Village is determined by market valuation with most units currently valued at between \$340,000 and \$360,000. Short term rentals are based on a yearly market valuation provided by a licensed valuer.

Lease for life residents pay a non-refundable fee of \$32,500 on entrance to the Village and a deferred management fee (DMF) of 5% for the first five years of tenure and a further 1% per annum of the balance for years six to 10 of tenure payable on exiting the Village (to a maximum of 5%). These fees are intended to cover the costs associated with refurbishment prior to being re-leased. The City is required to pay the refundable component of the entrance fee back to the resident within 45 days of exiting the village.

Lease for life residents currently pay an ongoing maintenance fee of \$480 per month to contribute to the day to day operations of the Village. Short term lease holders only pay the monthly rental amount which currently ranges from \$1,260 - \$1,300 per month. The City is responsible for paying the monthly maintenance fee applicable to short term rental leases and for any vacant units.





Land

The site is known as Reserve 38665, comprises 83,369m² and is vested in the City of South Perth for the purpose of Aged Persons Homes. The operation of CPV is subject to the *Retirement Village Act 1992.*

The land is zoned Residential R20/30 under Town Planning Scheme No.6 with a height limit of 7.5m. Under Draft Local Planning Scheme No.7, the land is proposed to be zoned Residential R50 with a height limit of three storeys. The site must be used in accordance with the current management order for Aged Persons Homes.

The City is currently seeking to change the tenure of the land to "conditional freehold" and has commenced discussions with the Department of Planning Lands and Heritage. Any change to land tenure will be subject to Ministerial approval. Conditional freehold does not change what the land can be used for (provision of aged persons homes) or allow for unfettered development of the site. The subject land would simply be freehold in the hands of an operator, conditional upon it continuing to be used as aged persons homes (retirement village). If at any stage in the future, it was no longer to be used for this purpose, the land would revert to the State.

Previous Council Decisions

In July 2018, following a briefing of elected members, Council considered a confidential item and resolved that the CEO should undertake some preparatory work to commence a confidential EOI process from reputable aged care operators/developers for part (Hostel only) or the entire site. The outcome of this was that a provider did express interest in the site, however the process did not proceed.

Resident concerns

One of the recurring concerns from CPV residents is development of the hostel site which was closed in 2014. Many residents have expressed desire for the hostel to be re-opened (to facilitate ageing in place) or redeveloped into additional units or gardens. The City engaged Ansell Strategic (independent advisory service specialising in aged care and retirement living) in September 2021 to conduct a survey of residents regarding the hostel site and potential improvements to CPV.

The survey found that residents valued the small homelike environment and the sense of community provided at CPV. One of their greatest concerns was the vacant hostel followed by maintenance costs, age of the buildings and poor internet and mobile coverage.

Current financial position

The City has significant concerns about the ongoing financial viability of CPV and its capability to sustain operations on the site. Over the past three years, the percentage loss increase year on year ranges from four to five per cent. The operating loss for financial year 2022 was \$406,721 including all costs and interest on Reserves, an increase from the previous financial year 2021 where the operating loss was \$329,299. The CPV Reserve balance as at the end of FY2022 was \$427,202 and it is anticipated that current year losses will see this reserve fully expended. Any future losses, previously funded from this reserve, would need to be subsidised by other City funding sources such as rates.

Whilst the CPV Loan Offset Reserve has a balance of \$19.2 million, this reserve exists to cash back the liability related to the payment of exit fees upon termination of leases for life. Typically, around 15 to 17 residents exit the Village per annum. The amount in the Reserve more than adequately covers this cost and is sufficient to cover the exit fees in the unlikely event that the majority of current residents exited the Village in the same year.

From a financial perspective, one of the primary issues being faced in operating the Village is the age of the buildings and associated infrastructure. An assessment of the capital required to provide a contemporary village able to provide the amenity expected by the market would be in the vicinity of \$100 million. Without such an investment, the Village will not be able to compete with other market offerings and the trend of units being attractive to short term rental arrangements rather than people willing to enter into long term agreements will continue. As a result, operating losses are likely to continue to grow, particularly as the maintenance and renewal requirements become greater.

Comment

Many local governments across Australia have opted to transition out of operating retirement living due to growing risk, compliance and regulatory requirements, funding constraints and complexity of the retirement living sectors.

Contemporary living trends for retirement villages include home care and ancillary services. Amenities such as in house cafes, gymnasiums, pools, hairdressing, GP and allied health professionals, spa, cinema and private dining are already offered in the more modern facilities within close proximity to Collier Park.

Assisted living units have recently emerged as an alternative for older people to delay or eliminate the need to enter residential aged care. These are purpose-built, fully equipped units where residents can receive their required care and support in their home as their care needs advance. These units are growing in popularity as an addition to independent living as they offer a continuum of care for older people.

Integrated sites are possible, with retirement living, assisted living and residential aged care all on one site as well as space for retailers, community facilities, allied health providers and general practitioners. With facilities available for wider public use, this business model is sustainable and offers great benefit to residents.

The City wants to improve and enhance the facilities available to current and future residents at CPV. It does not have the expertise – or the financial resources – to make significant improvements to CPV.

<u>Options</u>

Given the need for significant capital renewal and investment and ongoing operating losses, Council is required to consider options for the future of the site. There are three options.

	Option	Implications
1	Business as usual	• Operating losses and capital expenditure will continue
		• The funds required to subsidise the Village equates to a rate increase for all City ratepayers of around 1-2% of the current rate base or significant increase to the fees and charges paid by residents.
		• Needs of current and future residents will not be met.



2	Retain existing service model and conduct a staged redevelopment of units to contemporary standards, demolition of the disused hostel and development of additional units.	•	The City does not have the expertise or financial capacity to undertake this type of redevelopment Without changes to the leasing model, the future sustainability of CPV continues to deteriorate Ongoing subsidy from City rates revenue will continue to be required
3	The City commences a 'Request for Proposal' process and invites experienced retirement village operators to participate	•	Likely to result in a contemporary standard for retirement living for current and future residents The financial sustainability of the Village will be secured The financial sustainability of the City will be greatly improved

Request for Proposal Process

The City does not have the expertise, nor the capital reserves, to undertake significant development of CPV and provide a contemporary standard of retirement living. The Request for Proposal (RfP) enables the City to draw on the expertise of experienced retirement village operators to improve and enhance CPV and facilitate 'ageing in place'.

The RfP process will be conducted by Ansell Strategic and the City, in accordance with an evaluation framework and accompanying Vision Statement. These documents have been drafted in consultation with Council, feedback from CPV Resident surveys and advice from Ansell Strategic and set out the requirements which potential operators must respond to.

Council is not obliged to accept any proposal received and indeed all proposals may be rejected if they do not represent the desired outcomes for the City and residents of the Village.

Draft evaluation framework

The draft evaluation framework sets out the minimum requirement that proposals must respond to and is designed to give confidence to the City and Council that any potential proposal aligns with the City's priorities for CPV and protects the rights of current residents. Each dot point must be addressed.

It is understood that extensive and detailed criteria will restrict the market in terms of the number of operators willing to submit proposals during the RfP process and less criteria than below would widen the market. The criteria below reflects feedback from Elected Members with the interests of the current and future residents in mind.

Criteria	Weighting	Details
Organisational Reputation and alignment with CPSP Priorities	40%	• Alignment of the organisation with COSP priorities, as articulated in the accompanying Vision Statement and the City's Strategic Community Plan (SCP) 2021-2031



		 Positive historic and current organisational reputation in their industry(ies)
		• Demonstrated commitment and respondent strategy to redevelop the site into contemporary seniors and disability accessible accommodation
		• Demonstrated experience and expertise in operating retirement living accommodation
		• Capability to deliver care services (home care, disability supports and/or residential aged care) either themselves, through a care partner and/or outsourced service provider
		• Strong compliance record against the <i>Retirement</i> <i>Villages Act 1992 (WA), Aged Care Act 1997 (Cth)</i> and other relevant Acts and Standards
		• Demonstrated understanding and capability to adhere to the new requirements under the updated <i>Retirement Villages Act 1992</i> (WA), effective in 2023
Proven track record in	40%	 History of successfully completing similar transactions
completing similar transactions & redevelopments		 Proven track record showing successful staged redevelopment of retirement living and/or aged care on live sites (occupied units)
		 Proven track record of successfully managing stakeholder communication and engagement (consumers, staff, community) during a staged redevelopment
		• Commitment and plans to protect resident rights (security of tenure, lease agreements, provision of alternate accommodation during the staged redevelopment process, etc.)
		• Securing and assisting with the transition into new accommodation for residents who seek to remain at the Village
		• A commitment to secure tenure for renters for a minimum of 12 months post-transaction
Financial Capacity*	20%	• Viable organisation with the capacity to sustain site operations
		• Strong balance sheet position or demonstrated ability to secure financing for the transaction (lending facilities from banks, etc.

*Any indicative bid price received from interested parties will be considered separately from the qualitative criteria.



Vision Statement

The purpose of the 'Vision Statement' is to give greater clarity to prospective respondents about what is important to the City and to assist with responding to the criteria 'alignment with the City's priorities'.

The City's vision is for:

'A city of active places and beautiful spaces. A connected community with easily accessible, vibrant neighbourhoods and a unique, sustainable natural environment'

The SCP (2021-2031) provides greater insight into the City's priorities and values, particularly in relation to the environment (both built and natural), sustainability and accessibility. For the purposes of Collier Park Village, the City will view favourably responses that can demonstrate:

- A commitment to ensure that current residents with short term lease rental agreements can remain in the Village for as long as practical
- Strong commitment to, and respondent strategy, to facilitate 'ageing in place'
- A mix of accommodation and leasing arrangement options at a range of price points to appeal to a broad cross-section of the market
- Environmentally sustainable building design with consideration towards seniors and disability accessible accommodation and community amenities, with the majority of dwellings to be designed in accordance with the Platinum Standard of the Livable Housing Design Guidelines (Fourth Edition)
- A commitment to retain natural vegetation and tree canopy (where practical) and/or a plan detailing proposed plantings for all development stages
- An overview of the proposed staged development approach for the site which demonstrates an understanding of the City's planning frameworks

Should Council accept the Officer Recommendation, a more detailed Vision Statement will be drafted. It is not standard practice for criteria related to specific objectives or targets (for example, protection of specific trees and type of accommodation to be provided) in the evaluation framework as these are overly prescriptive and will limit the responses provided. An overly prescriptive set of evaluation criteria may result in the City receiving no responses or non-conforming responses to the RfP process.

As noted previously, Council is not obliged to accept any proposal received and indeed all proposals may be rejected if they do not represent the desired outcomes for the City and residents of the Village.

Timelines and next steps

Should Council accept the Officer Recommendation, the City anticipates that the RfP process will commence by the end of April 2023. Submissions will be evaluated jointly by the City and Ansell Strategic. An evaluation report will be provided to the City around May/June 2023. The City will review the report and present findings to Council together with its recommendation around July-August 2023 for decision. Council is not obliged to accept the Officer Recommendation.

The City will continue to operate CPV during the RfP process and there will be no changes to operation of CPV or the services provided to residents.

City of South Perth

28 March 2023 - Ordinary Council Meeting - Agenda

Protections for Residents during the RfP process

The City acknowledges that the RfP process will cause uncertainty for residents of CPV and their families. To assist residents, the City has agreed that there will be no increases in fees and charges in 2023 (a yearly increase is usually applied each October) and will offer all residents with short term rental agreements a 'Deed of Variation' (extension) for 12 months from the date the City signs the contract with the new Operator (anticipated to be around October 2023). Residents will have security of tenure for the duration of the Deed of Variation.

Lease for Life residents have protections under the *Retirement Villages Act 1992* (WA) and can remain in their dwellings regardless of who operates the Village.

Implications for residents

There will be no changes for residents in the short term. Assuming there is a proposal that meets the evaluation criteria, a decision of Council to endorse the proposal is required before any contractual negotiations can commence. The City anticipates that should contractual negotiations be successful the transition will be complete by around October 2023.

The City has sought to secure a number of protections for residents as part of the RfP process. One of the evaluation criteria is a 12 month guarantee from the date that the City signs the contract with the new operator, that no resident with a short term lease will be required to move from their home. This requirement reflects the Deed of Variations that will be offered to residents with short term leases by the City when the City signs the contract with the new Operator.

In addition, proposals must demonstrate how the rights of all residents will be protected during the transition process and supports for residents during any potential relocation within the Village.

All of the contractual and legislative entitlements that residents currently have will continue to remain in place with any new operator. Arrangements for Lease for Life residents will be transferred to the new operator.

In the short term residents will notice that not all units will be refurbished as it is beneficial to have some units in the older part of the Village vacant to facilitate options for a new operator.

The longer term impact of this decision is that a new operator will provide the best outcome for Collier Park Village residents, ratepayers and the wider community and will ensure that the Village can continue to operate in a financially viable manner into the future.

A new operator will be able to provide the additional amenity and supports that will enable residents to stay in the Village as long as possible and not have to transfer to other facilities when additional support is required.

Implications for staff

Until Council makes a decision on the outcomes of the RfP process, there will be no change to the staff operations.

As part of their submission, prospective operators are expected to nominate plans for staff. Typically, operators like to ensure continuity of staff in the short to medium term.



The City will keep the staff informed and follow appropriate processes, once Council has made a decision on the outcome of the RfP process. Staff will be supported through the City's normal supports including our Employee Assistance Program.

Consultation

2021 Engagement

In 2021 members of the CPV Residents Committee expressed their concern about the vacant hostel and sought to obtain support for reopening/redeveloping the hostel. In October 2021 to inform any future use, Ansell Strategic conducted a survey and workshop with the Village Residents to enable them to articulate the primary issues they are facing and options for the portion of the site where the decommissioned hostel is located. The following was indicated :

- Convert decommissioned hostel to gardens
- Upgrade internet and mobile coverage
- Multipurpose centre health/activities
- Indoor/outdoor café
- Training centre for nurses and carers
- Somewhere for respite care

The findings of the 2021 engagement informed the development of the evaluation framework and accompanying Vision Statement.

RfP process

CPV residents and staff were briefed on the contents of this report and the RfP process in separate meetings held on 15, 16 and 20 March 2023.

Elected member briefings were held on 14 November 2022, 30 January 2023 and 7 March 2023.

Policy and Legislative Implications

CPV is bound by the *Retirement Villages Act 1992*, Retirement Villages Regulations 1992 and associated Fair Trading (Retirement Villages) Code.

Arrangements for CPV staff are covered by the City of South Perth Workforce Enterprise Agreement 2022.

Financial Implications

For the City to upgrade the units to improve their amenity, meet current accessibility standards (such as wider doorways and improvements to bathrooms) and enable greater care supports to be provided in the home, an investment of around \$100 million would be required (over five to ten years).

The operating loss of CPV for FY 2022 was **\$406,721** including all costs and interest on Reserves. This is an increase from the previous year.

The CPV Reserve balance as at the end of FY2022 was \$427,202 and it is anticipated that current year losses will see this reserve fully expended. Any future losses, previously funded from this reserve, would need to be subsidised by other City funding sources such as rates. Preliminary calculations by the City estimate a rate increase of one to two per cent would need to be applied to all rate payers next financial year to cover this shortfall.



The financial sustainability of the Village specifically and the City in general is contingent upon action being taken to address this. This report provides the recommended course of action.

Key Risks and Considerations

Risk Event Outcome	Financial Loss
	An adverse monetary impact on the City as a consequence of a risk event occurring. A grading is assigned to different levels of potential loss relative to the significance of the impact on the City's ongoing operations and its ability to deliver expected services.
	Legislative Breach
	Refers to failure to comply with statutory obligations in the manner in which the City, its officers and Elected Members conduct its business and make its decisions and determinations. This embraces the full gamut of legal, ethical and social obligations and responsibilities across all service areas and decision making bodies within the collective organisation
	Reputational Damage
	Deals with adverse impact upon the professional reputation and integrity of the City and its representatives whether those persons be appointed or elected to represent the City. The outcome can range from a letter of complaint through to a sustained and co-ordinated representation against the City and or sustained adverse comment in the media.
Risk rating	High
Mitigation and actions	The City has limited expertise in retirement living and with the upcoming changes to the <i>Retirement Villages</i> <i>Act 1992</i> (WA), it will become increasingly difficult for the City to fulfil its obligations under the Act.
	The RfP process will allow the City to evaluate the best option for CPV which supports current and future residents, facilitate ageing in place and ensures the overall financial viability for CPV and the City.



Strategic Implications

This matter relates to the following Strategic Direction identified within Council's <u>Strategic</u> <u>Community Plan 2021-2031</u>:

Strategic Direction:	Community
Aspiration:	Our diverse community is inclusive, safe, connected and
	engaged
Outcome:	1.2 Community infrastructure
Strategy:	1.2.2 Effectively develop, manage and optimise the use of the
	City's properties, assets and facilities

Attachments

Nil.



10.1.2 Proposed Lease Agreement for the Collins Street Centre Playgroup (Inc.) located at the Collins Street Centre, Collins Street, South Perth

File Ref:D-23-11315Author(s):Patrick Quigley, Manager Community, Culture and RecreationReporting Officer(s):Vicki Lummer, Director Development and Community Services

Summary

This report seeks approval for the City of South Perth to enter into a new lease agreement with Collins Street Playgroup (Inc.) for its continued use of part of Collins Street Centre located on Lot 11 & Lot 13, on the Corner of Collins Street and Shaftesbury Street, South Perth, for a five-year term with an option of renewal for a further five year term.

Officer Recommendation

That Council:

- 1. Approves a lease agreement between the City of South Perth and Collins Street Playgroup Inc. for its continued use of part of Collins Street Centre located on Lot 11 & Lot 13, on the Corner of Collins Street and Shaftesbury Street, South Perth, subject to the following main terms and conditions:
 - a. Use of the playgroup room, nature play outdoor area and storage shed;
 - b. Playgroup purposes;
 - c. A term of five years with an option of renewal for a further five-year term;
 - d. A peppercorn/\$1 annual rental (if demanded) to reflect the Playgroup's small-scale operation and in recognition of the community benefits provided by the Playgroup to local families;
 - e. An annual contribution of \$360 for storage costs; and
 - f. An annual contribution of \$500 towards outgoings, utilities and minor building maintenance costs.
- 2. Authorises the Mayor and Chief Executive Officer to sign and affix the Common Seal to the lease documentation between the City of South Perth and Collins Street Centre Playgroup Inc. for its continued use of part of Collins Street Centre located on Lot 11 & Lot 13, on the Corner of Collins Street and Shaftesbury Street, South Perth.

Background

The Playgroup was established in 1986 and is one of the longest operating playgroups in Western Australia. The Playgroup is also a member of Playgroup WA.

The Playgroup offers a diverse range of toys, books, arts and crafts and play opportunities for children (newborns to 5 years). Children who attend the playgroup can participate in formal or informal playgroup sessions that are scheduled Mondays to Fridays each week.



10.1.2 Proposed Lease Agreement for the Collins Street Centre Playgroup (Inc.) located at the Collins Street Centre, Collins Street, South Perth

The Playgroup Inc. is a small community group with a current membership of approximately 30 children.

The Playgroup occupies part of the Collins Street Centre, which is situated on land owned freehold by the City and set aside for 'parks and recreational' purposes.

The City has the power to use the land as required, which may include leasing it to a third party.

The Playgroup has previously occupied/used a portion of the Collins Street Centre under an annual hire arrangement with the City. However, it is recommended that this arrangement is transferred to a lease agreement in the future to provide more clarity about the roles and responsibilities of the tenant, especially as the Playgroup has exclusive use of the playgroup room, nature play outdoor area and storage shed at the Centre.

The Playgroup has recently expressed its desire to continue occupation of the premises, so the City has undertaken preliminary consultation with the Playgroup regarding the proposed new lease agreement. Until the lease agreement can be developed, the tenant continues to provide a playgroup service at the site under a 'holding over' arrangement with the City.

Comment

The Playgroup is an acceptable tenant as it meets an ongoing community need, especially assisting local families with young children participate in play opportunities.

The proposed terms for the new lease agreement have been negotiated based on the following considerations that the Playgroup:

- Has a long history of facilitating a playgroup service within the local community, and is willing and able to continue this role;
- Operates on a low annual operating budget and has agreed to be responsible for making an annual contribution towards outgoings, utilities, minor building maintenance costs and storage costs; and
- Has low-income generation ability that is mainly achieved through membership fees and donations.



The site plan for the proposed lease of the Playgroup is highlighted in **Figure 1 below**.

Figure 1: Aerial photograph of the subject site (2023).



28 March 2023 - Ordinary Council Meeting - Agenda

10.1.2 Proposed Lease Agreement for the Collins Street Centre Playgroup (Inc.) located at the Collins Street Centre, Collins Street, South Perth

Consultation

The City has been in consultation with the Playgroup about transferring to a lease agreement and they have agreed to the proposed terms and conditions.

Granting a new lease of the premises for 10 years will ensure continued provision of a playgroup service at this location. The Playgroup has been a good tenant and the recommended terms represent an appropriate outcome for both parties. As a safeguard, the new lease agreement will include a redevelopment clause in case the land is required for other purposes into the future.

Policy and Legislative Implications

The following legislation and policies are relevant:

- Local Government Act 1995
- City of South Perth Policy P609 'Management of City Property'

Local Government Act 1995

Under Section 3.58 of the *Local Government Act 1995* (the Act), a disposition of land includes leasing of local government property. If a local government does not dispose of property via a public auction or the public tender method, the proposal must be advertised for public comment – unless the proposal is an 'exempt' disposition.

A disposition of property is exempt from Section 3.58 under Regulation 30, Part 6 Miscellaneous Provisions of the Local Government (Functions and General) Regulations 1996 if the land is to be used for charitable, benevolent, religious, cultural, educational, recreational, sporting or other like purposes. As the Playgroup is seeking use of local government property for recreation, the intended use of the land is exempt from section 3.58 of the Act. The Playgroup is an incorporated association.

City of South Perth Policy P609 'Management of City Property'

Under Policy P609 Management of City Property, leases with community groups are to be negotiated consistently with the following principles:

- Leases will be for a period of five years with a five-year option;
- Leases to be set for a rental amount which is calculated using the following formula: 0.1% of the insured value of the facility or a minimum of \$1,000 per annum.
- All groups will be required to adhere to the 'Property Maintenance Schedule' for the respective facility; a document which sets out the responsibilities of both parties.

Policy P609 also makes provision for Council to grant a donation in subsidy of the rental amount where the proposed tenancy would provide a demonstrable benefit to the local community.

Financial Implications

The Playgroup is financially viable/sustainable but is a small-scale operation, which is evidenced by its current financial position. The Playgroup's profit and loss statement and balance sheet is attached in **Confidential Attachment (a)**.

The current insurance value of the centre building areas used by the Playgroup is estimated at \$200,000, so in applying the City's rental calculation method for the Playgroup, the new lease agreement would usually be set at a minimum of \$1,000 per annum (plus GST).

10.1.2 Proposed Lease Agreement for the Collins Street Centre Playgroup (Inc.) located at the Collins Street Centre, Collins Street, South Perth

However, the City supports continuation of the current peppercorn arrangement, in recognition of the Playgroup's small-scale operation with low cash/assets; limited income generation ability; and in recognition of the ongoing community benefits provided by the Playgroup to local families.

Under the new lease agreement arrangement, the Playgroup will become responsible for making an annual contribution towards outgoings, utilities, minor building maintenance costs and storage costs. The City will be responsible for the cost of preparation and lodgement of the lease document.

Risk Event Outcome	Legislative Breach
	Refers to failure to comply with statutory obligations in the manner in which the City, its officers and Elected Members conduct its business and make its decisions and determinations. This embraces the full gamut of legal, ethical and social obligations and responsibilities across all service areas and decision- making bodies within the collective organisation.
Risk rating	Low
Mitigation and actions	The proposed new lease agreement will mitigate a potential legislative breach by outlining the terms and conditions regarding the approved use of the land by the lessee. It will also enable the parties to comply with legislative requirements relating to leasing of local government property.

Key Risks and Considerations

Strategic Implications

This matter relates to the following Strategic Direction identified within Council's <u>Strategic</u> <u>Community Plan 2021-2031</u>:

Strategic Direction:	Community
Aspiration:	A diverse, connected, safe and engaged community.
Outcome:	1.2 Community infrastructure
Strategy:	1.2.2 Manage the provision, use and development of the City's properties, assets and facilities

Attachments



10.3 STRATEGIC DIRECTION 3: ENVIRONMENT (BUILT AND NATURAL)

10.3.1 Draft Local Planning Scheme No. 7 - Consideration of Submissions and Recommendation

File Ref:	D-23-11316
Author(s):	Jessica Birbeck, Principal Strategic Planner
Reporting Officer(s):	Vicki Lummer, Director Development and Community Services

Summary

Draft Local Planning Scheme No. 7 (LPS 7) was adopted by Council on 24 August 2021 and modified by the Western Australian Planning Commission (WAPC) on 31 May 2022 prior to public consultation from 31 August 2022 to 29 November 2022.

The Planning and Development (Local Planning Schemes) Regulations 2015 (the Regulations) require Council to consider all submissions and pass a resolution to either support draft LPS 7, not support draft LPS 7, or support draft LPS 7 with modifications to address issues raised in submissions. The timeframe for this recommendation is 120 days after the end of the submission period, being 29 March 2023.

The City received 470 submissions during the engagement period, including 331 feedback forms (325 online, 6 hard copy) and 139 written responses (137 emails and 2 hard copy). Four petitions were also received by the City.

This report recommends that Council supports draft LPS 7 with modifications to address issues raised in submissions.

Officer Recommendation

That Council:

- Pursuant to Regulation 25(3) of the Planning and Development (Local Planning Schemes) Regulations 2015 SUPPORTS draft Local Planning Scheme No. 7 with proposed modifications to address issues raised in the submissions, as set out in Attachment (a) – Draft Local Planning Scheme No. 7 - Schedule of Text and Map Modifications.
- 2. Pursuant to Regulation 28(1) of the Planning and Development (Local Planning Schemes) Regulations 2015, requests the Chief Executive Officer to forward draft Local Planning Scheme No. 7 to the Western Australian Planning Commission with all relevant information required by Regulations.

Background

At its meeting held 27 June 2017, Council considered a report on the Review of Town Planning Scheme No. 6 (TPS 6). Council resolved to recommend to the Western Australian Planning Commission (WAPC) that TPS 6 required review and that a new local planning scheme should be prepared. The City received endorsement from the WAPC in October 2017 that a new local planning scheme should be prepared.



A scheme review is a multi-staged process. The first stage is the preparation of a Local Planning Strategy (the Strategy). The Strategy is a fundamental part of the City's local planning framework and sets the strategic direction for planning and development in the City over the next 10 to 15 years. The City prepared the Strategy from mid-2017 to mid-2018. Following formal public consultation in early 2019, Council endorsed the Strategy in July 2020 followed by WAPC endorsement in February 2021.

Draft Local Planning Scheme No. 7 (LPS 7) was adopted by Council on 24 August 2021 for advertising and was modified by the WAPC on 31 May 2022. Public consultation was undertaken from 31 August 2022 to 29 November 2022. The City received 470 submissions during this period, which raise a number of issues which have been summarised into key themes. This report discusses the feedback received and recommends Council support draft LPS 7 with modifications.

Consultation

Draft LPS 7 was advertised for 90 days, in accordance with the Planning and Development (Local Planning Schemes) Regulations 2015 (the Regulations), from Wednesday 31 August 2022 until Tuesday 29 November 2022.

In accordance with the Regulations, the City prepared a notice giving details of:

- a. the purpose of the draft scheme;
- b. how the draft scheme is to be made available to the public;
- c. the manner and form in which submissions may be made;
- d. the period for making submissions and the last day of that period.

The Regulations stipulate the following minimum requirements for advertising:

- a. publish the notice and copy of draft LPS 7 on the website of the local government and in the offices of the local government;
- b. publish the notice in a newspaper circulating in the local government's district;
- c. give a copy of the notice to each public authority that the local government considers is likely to be affected by the draft local planning scheme;
- d. advertise the draft local planning scheme as directed by the Commission and in any other way the local government considers appropriate.

Opportunities for stakeholder and community engagement

In addition to the minimum requirements set out by the Regulations, the City provided further opportunities to engage the community. Specifically, the City undertook the following during the advertising period:

- 28,339 letters were sent to landowners, occupiers and landowner/occupiers detailing the advertising of draft LPS 7 including where to find out more information, ways to provide feedback and drop-in information session dates and locations;
- Notification was sent to relevant State agencies, service providers, adjoining local governments, 15 schools, 10 local community groups, the City's Inclusive Community Advisory Group (ICAG), South Perth Youth Network (SPYN) and Reconciliation Action Plan (RAP) Working Group detailing the advertising of draft LPS 7 including where to find out more information, ways to provide feedback and drop-in information session dates and locations;



- Information displays were set up at the City's Civic Centre, South Perth Library and Manning Library;
- The City set up a custom LPS 7 email address to respond to enquiries and receive email submissions;
- The LPS 7 webpage on Your Say South Perth (YSSP), the City's online engagement website, was the central online repository for all draft LPS 7 resources, including a helpful explanatory video, document library (with five information sheets and draft LPS 7 documentation), a list of frequently asked questions, a link to an online mapping tool, a timeline of events and a public question and answer tool for use by the community;
- A customised online mapping tool was developed to ensure ease of comparison between the existing TPS 6 and draft LPS 7 and hosted on the YSSP LPS 7 webpage, together with a detailed user guide;
- The YSSP webpage outlined a number of ways in which a submission could be made to the City, including an online feedback form on YSSP, by email, or by mail;
- 188 people attended five drop-in information sessions hosted in various locations throughout the City during evenings and weekends:
 - Session 1 Collins Street Centre (Wednesday 14 September, 4pm 7pm) 30 people.
 - Session 2 Collins Street Centre (Wednesday 21 September, 4pm 7pm) 20 people.
 - Session 3 South Perth Civic Centre (Saturday 15 October, 10am 1pm) 71 people.
 - Session 4 George Burnett Leisure Centre (Thursday 20 October, 4pm 7pm) -30 people.
 - Session 5 Manning Library (Saturday 12 November, 10am 1pm) 37 people.

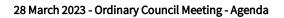
The City's Planning Officers were available at each session to provide information and answer questions in relation to draft LPS 7.

• Strategic Planning Officers were available by phone, in person, or via an online meeting during business hours throughout the whole of the engagement period.

<u>Advertising</u>

During the engagement period, draft LPS 7 was advertised in the following ways:

- Two advertisements in the local newspaper;
- One article in September edition of Peninsula Magazine sent to 24,000 residents and businesses;
- Three articles in Peninsula Snapshot eNewsletter, sent to 14,919 subscribers;
- Three direct emails to the Strategic Planning Project database, with over 2000 subscribers from previous planning engagement projects;
- One media release published on the City's website;
- Eight Facebook posts on the City's Facebook Page (Reach: 5,733, Clicks to YSSP: 66);
- Four Instagram stories (627 total story views);





- LPS 7 banner signs in ten locations across the City;
- An email signature banner on all outgoing City of South Perth emails throughout the engagement period.

Stakeholder and Community engagement reach

- From Wednesday 31 August 2022 until Tuesday 29 November there were approximately 9,900 visits from approximately 7,000 visitors to draft LPS 7 YSSP webpage;
- The City responded to 15 questions publicly and four privately via on the YSSP webpage;
- 325 participants completed the online feedback form via YSSP;
- Six hard copy feedback forms were received;
- The draft LPS 7 custom online mapping tool was used 12,823 times.

Analysis of Feedback

The City received 470 submissions during the engagement period, including 331 feedback forms (325 online and six hard copy) and 139 written responses (137 emails and two hard copies).

The City also received three petitions which were received by Council at the December 2022 Ordinary Council Meeting:

- 1. 'LPS7 Preservation of Large Trees Over 8m in Height on Private Property' 77 verified signatures;
- 2. 'Proposed LPS7 Areas 4 and 7' 355 verified signatures;
- 3. 'Requested amendment to Draft LPS7 Canning Highway Places 3, 4 and 5' 139 verified signatures.

Consideration of submissions

In considering all 470 submissions, the City undertook a review process whereby each submission was read in its entirety and summarised into key points. All submissions were summarised for the purpose of identifying key themes and issues. An analysis of those themes and issues was then undertaken to determine potential solutions.

A high proportion of submissions were made using the LPS 7 feedback form. The feedback form was structured to enable detailed comments to be provided separately on each of the 11 'Growth areas', identified by the Strategy, which are proposed for density increases under draft LPS 7. The feedback form also asked for comments in relation to the preservation of trees on private property.

Analysis of the submission feedback resulted in a list of common issues raised across all submissions, specific issues raised for each growth area and site specific issues. Each of these are discussed below under the relevant sections.

The City held three workshops with Elected Members to provide an overview of the feedback received and explore whether the officer recommendations appropriately address the issues raised. The recommendations were reviewed to ensure consistency with the planning framework and to ensure that they can be appropriately implemented.

The result of this process was a comprehensive schedule of modifications that address the key issues raised in submissions as discussed below. Refer **Attachment (a)** – Draft Local Planning Scheme No. 7 - Schedule of Text and Map Modifications.

Themes and issues raised across all submissions

A summary of the key issues raised across all submissions and the themes formed is provided in Table 1 below. The City's response to the themes and issues is provided in the Discussion section below. The complete schedule of submissions and officer response is provided in **Attachment (b)**.

Table 1 – Common	Themes and	Issues
------------------	------------	--------

No.	Theme	Issue raised
1	Trees on private property	Loss of urban tree canopy and leafy green feel of the area. Increased pressures from urban infill and climate change.
2	Character and amenity	Impact on local character, streetscapes and village atmosphere.
		Concern for built form impacts (privacy, overshadowing, building height, building bulk).
3	Density	Additional density is not supported. Densities are already high.
		Concern for density transitions.
		Densities could be higher.
4	Traffic	Increased traffic as a result of density.
5	Parking	Impact on street parking, narrow roads.
6	transport	Increased pressure on existing public open space and community facilities.
	infrastructure upgrades	Concern for capacity of local schools.
		Impact on services - Power, water, sewer.
		Public transport improvements required.
7	Other matters	Decline in property values.
		Burch Street Car Park.
		Manning Senior Citizen's Centre.
8	Consultation	Inadequate consultation.



Discussion

Trees on Private property

Theme 1 –		Loss of urban tree canopy and leafy green feel of the area.
Trees on privat	e property	Increased pressures from urban infill and climate change.

In August 2021, when Council endorsed draft LPS 7 for advertising, a provision was included which required development approval to be obtained to remove or prune a tree over 8m in height on private property. As part of the WAPC's consent to advertise draft LPS 7, the City was directed to modify the Scheme text to remove this provision. No reasons were provided by the WAPC to justify this modification.

The City's Strategic Community Plan includes specific strategies to 'Maintain and improve ecosystem biodiversity in the City' and 'Enhance the City's urban forest'. As identified by the City's Urban Forest Strategy, over the last 30 years tree canopy cover on private land (which constitutes 45% of the City's total tree canopy) has declined by up to 20%. Furthermore, the opportunities for delivering additional trees on public land are insufficient to keep up with the loss of trees on private land.

There is growing pressure on the urban tree canopy from infill development and climate change. The absence of appropriate mechanisms in the State planning framework to retain trees on private land prompted the City to investigate the implementation of tree retention provisions through the local planning framework, and specifically, as part of the preparation of draft LPS 7.

The advertising for draft LPS 7 included a question in the feedback form to understand whether the community would support protection of large trees over 8m in height on private property. The following feedback was received:

- Support 78.9% (307 submissions)
- Objection 16.2% (63 submissions)
- Unsure 4.9% (19 submissions)

Submissions in support of tree retention requirements discussed the benefits that trees in urban environments provide, including improved human physical, psychological and social health and wellbeing, enhanced liveability through improved amenity and air quality, climate change mitigation and adaption through carbon sequestration and reduction of the urban heat island effect by shading, and provision of habitat for wildlife.

The submissions against or unsure of the tree retention requirements included concerns relating to private property rights, safety, impacts to services and private property and limitations to redevelopment opportunities. Of the submissions which were received in support, 73% were from residents or landowners within the City of South Perth and 27% were from submitters external to the City. This overwhelming support has contributed to the City's recommendation to modify the Scheme Text to include tree retention requirements.

Scheme provisions and a draft supplementary local planning policy (refer **Attachment (f)** – Tree Preservation Local Planning Policy) have been prepared to address removal of trees on development sites and removal of trees on private land where no development is occurring. The intent of the scheme provisions and policy is to prevent clearing of large trees prior to the submission of a development application so that an assessment can be undertaken to determine if trees can be reasonably accommodated and retained.

The policy recognises the need to balance infill development and urban tree canopy outcomes and encourages innovative built form and design solutions. The policy also addresses concerns raised in submissions in relation to safety and impacts to services and private property and applies a practical approach to tree preservation. The recommended approach is discussed in detail below.

Recommended approach

Removal of mature trees from sites prior to submission of a development application (or in many instances where no development is occurring at all) is often experienced across the City. It is acknowledged that the recently released Medium Density Codes offers incentives for the retention of 'Significant existing trees', including reduction of soft landscaping area by 10% for single and grouped dwellings, and reduction of 'average site area' by 10% for multiple dwelling proposals. It is noted that similar provisions currently operate within the R-Codes Vol.2, whereby retention of a tree on a development site permits the reduction of the required deep soil area from 10% to 7%.

These requirements, which apply to retention of a single significant tree only (regardless of land area or number of existing significant trees on a site), do not offer sufficient incentive to prevent clearing of land prior to a development application (particularly for the development of grouped dwellings) of which Perth's inner and middle-ring metropolitan suburbs have experienced over the last 20 years. Additionally, the deep soil planting requirements in the R-Codes (Vol 1 and Vol 2) do not compensate for the loss of large mature tree canopy and will take years to achieve the same level of maturity.

Draft LPS 7 is therefore proposed to be modified to include the requirement to obtain development approval prior to removing a tree over 8m in height. Removal of a tree is stated to include ring-barking, cutting down, topping, lopping, removing, pruning, transplanting, filling or excavating around, injuring, or wilful destruction.

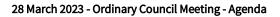
The 8m height criteria was selected in line with the R-Codes Vol 2, consistent with the 'nominal height at maturity' rate of medium trees. In addition, trees over 8m in height make up 48.5% of the City's urban canopy (DPLH, 2020) and make significant contributions to the character and amenity of our suburbs.

The City has recently engaged ArborCarbon, a company which provides 3D modelling of tree canopy area, to assist in monitoring our urban tree canopy. ArborCarbon maps trees across different height bands and displays this information spatially on an interactive map. This data will allow the City to identify trees over 8m in height for compliance purposes and allow landowners to undertake a self-assessment to determine if approval is likely to be required to remove a tree on private property. The same approach is used successfully by the City of Sydney as discussed below in *Investigation of alternative approaches.*

In addition to the above Scheme provision, the City also proposes the following exemptions to the requirement to obtain development approval:

- The tree is identified in a local planning policy as an unwanted species; or
- Tree pruning removing less than 10% of a trees canopy provided it does not damage or affect the health or structural stability of the tree; or
- As specified in a local planning policy.

The above exemptions apply a practical approach to the protection of large trees and permit minor pruning which would allow clearances to be maintained from boundary fences, buildings, for safety purposes and for general amenity.





By providing further exemptions to be specified in a local planning policy, this allows the City to monitor the implementation of the requirements and apply greater exemptions if required.

Provisions are proposed under Clause 32 of draft LPS 7 to identify matters the City will give due regard when assessing an application to remove a tree including:

- Risk of personal injury and/or damage to buildings, structures or services;
- Structural soundness of the tree(s);
- Whether the pruning or removal of tree(s) including disturbance to the root zone (as defined by the dripline) is likely to occur;
- any other matters contained within a local planning policy.

The draft policy includes further detail in relation to the above.

Draft Local Planning Policy

A draft local planning policy has been prepared to provide further guidance for the assessment and determination of development applications for the removal of trees as required under the proposed scheme provisions. The draft policy is provided for information purposes at this stage and is intended to demonstrate how the scheme provisions will operate within the planning framework. The draft policy requires further development and testing and would also be subject to a community consultation process prior to adoption, should provisions for tree retention within draft LPS 7 be included in the gazetted version of draft LPS 7.

In summary, the local planning policy includes the following:

- Matters to be given due regard in the assessment of a development application for tree removal and tree pruning;
- Tree replacement requirements when tree removal is supported;
- Information required to be submitted with an application.

It is noted that the proposed scheme and policy provisions will generate additional development applications per year and that greater support will be required from other internal business units as part of the assessment and approval process. The City will need to evaluate its resources to ensure implementation of the proposed Scheme provisions can be achieved should the provisions be supported by WAPC and the Minister.

Investigation of alternative approaches

Development of the proposed scheme provisions and policy were informed by a review of planning mechanisms used (and currently being investigated) by local governments in Western Australia and interstate to retain trees on private land. The summary below provides an overview of Significant Tree Registers, Local Laws and the City of Sydney's approach, which the proposed provisions are largely modelled on.

• Significant Tree Register

The City has an existing Significant Tree Register which operates under TPS 6 and is proposed to be carried over to draft LPS 7. The Significant Tree Register provides a high order of protection to trees which hold significant value for their visual, aesthetic, botanic, scientific, ecological, historical, commemorative, cultural or social aspect. Once registered, the tree is listed on the title of the property it is planted on. Trees of Significance cannot be removed, pruned or maintained in any way without written permission from the City.

Due to the resourcing requirements and registration processes involved, the Significant Tree Register is therefore inappropriate as a mechanism to address large-scale City-wide urban tree canopy.

Local Laws

Local governments in Queensland and Victoria use local laws for tree protection on private property (for example, the Brisbane City Council Natural Assets Local Law 2003 and Victoria's City of Darebin Tree Protection Local Law 2019). In WA, the Joint Standing Committee on Delegated Legislation has ruled that local laws for tree protection on private land are inappropriate. This is based on interpretation of the *Local Government Act 1995*, and its ability to regulate activities of landowners/occupiers on private property.

• City of Sydney

The NSW Government has committed to achieve 40% urban tree canopy cover for Greater Sydney by 2036. Within the City of Sydney, alongside significant levels of urban renewal and infill development, tree canopy cover has increased since 2008, from 15.5% to 19.8% in 2022. City of Sydney is one of the few councils in Australia to have consistently increased canopy over the past decade, which is a result of comprehensive tree preservation and replenishment framework.

The State Environmental Planning Policy (Biodiversity and Conservation) 2021 requires approval prior to removal of vegetation on private property and enables specific criteria to be set out in a Development Control Plan. The City of Sydney's Development Control Plan 2012 specifies approval is required for works to a tree with a height of 5m or more, canopy spread of over 5m, or a trunk diameter of more than 300mm. Exemptions to this requirement are based on tree species, where pruning does not remove more than 5% of the tree canopy, or if the tree is dead, dying or a risk to human life or property (which is to be demonstrated to the City with a report from a qualified arborist).

The City of Sydney uses tree modelling data from ArborCarbon which is made publicly available for landowners and the community, and allows the City to track canopy rates across time and for compliance purposes. The approach by the City of Sydney has been implemented successfully and is fully operational.

Character and Amenity

Theme 2 – Character and amenity	Impact to local character, streetscapes and village atmosphere.
	Concern for built form impacts (privacy, overshadowing, building height, building bulk).

It is acknowledged that change will occur in areas that are subject to higher density located close to activity centres and public transport to accommodate the expected population growth. This change will be gradual and guided by provisions within the State and local planning framework.

Policy P351.5 Streetscape Compatibility – Precinct 5 'Arlington' and Precinct 6 'Kensington' will be reviewed as part of the development of the new local planning policy framework under draft LPS 7. As part of this process the potential for wider application of this policy and scope can be investigated. This is consistent with the Strategy action which identifies the need to prepare local planning policies for each of the consolidated precincts where specific development provisions to maintain and enhance the character are required.





In addition, the City's Local Heritage Inventory and Heritage List are used to conserve cultural heritage. As identified by the Strategy, a review of the City's Local Heritage Inventory (and associated local planning policies) will be undertaken in the short-term following gazettal of draft LPS 7, in accordance with the *Heritage Act 2018.*

Overshadowing, solar access, visual privacy, building height and setbacks are controlled through the planning framework, in particular through the R-Codes for new residential development. No changes to draft LPS 7 are required in relation to this matter.

Density

Theme 3 –	Additional density is not supported. Densities are already high.
Density	Concern for density transitions.
	Densities could be higher.

The State Government's Perth & Peel@3.5 million and its associated sub-regional frameworks are the key instruments for achieving a more consolidated urban form that will reduce dependence on new urban greenfield developments to accommodate the anticipated population growth of the Perth metropolitan area. The State Government has set dwelling targets for all local governments to meet by 2050. In this regard, the Central Sub-regional Planning Framework identifies an infill target for the City of South Perth of 8,300 additional dwellings to be achieved by 2050.

Extensive community engagement was undertaken as part of the preparation of the Strategy to determine where and how this growth should occur. The Strategy was endorsed by Council in July 2020 and identifies eleven growth areas to accommodate new dwellings and population growth, largely within activity centres and along key urban transport corridors. The Strategy Map is prescriptive and identifies potential future zoning, growth area boundaries and level of density (through density bands) for each growth area for the implementation through draft LPS 7. Draft LPS 7 must be consistent with the Strategy and must achieve the specified infill targets.

Proposed densities in draft LPS 7 have been carefully considered and are consistent with the Strategy in that they apply transitions from high intensity development to low intensity to interface with the existing suburban areas. Submissions requesting densities higher than the density bands identified in the Strategy are not supported. Similarly, submissions requesting reduction of densities, which would result in either unacceptable transitions or redevelopment outcomes based on location are not supported.

Traffic

Theme 4 - Traffic	Increased traffic as a result of density.
-------------------	---

Flyt was commissioned by the City as part of the preparation of the Integrated Transport Plan (ITP) to undertake a traffic and congestion forecast. The forecast was informed by an analysis of the road network's performance, crash information, and the City's public transport and active transport networks. The forecast also analysed outputs from MRWA's road network (ROM24) model and provided a capacity assessment and modelling outputs to inform recommended actions specific to road transport. Other sources of data included real time travel time surveys (online and recorded timings) and SCATS (Sydney Coordinated Adaptive Traffic System) intersection vehicle and signal timing data.



Whilst there are some obvious congested locations in the City during weekday peak periods, as is commonplace in many parts of the Perth Metropolitan Area, none of those observed identify failure of the network to cope or limit strategic land use goals of the City.

The City will therefore consider the increase in traffic generated by population growth as part of its routine review and upgrading of road infrastructure and ongoing traffic management, having regard to the outcomes of the LPS 7 and recommendations of the ITP. In particular to implement actions to reduce reliance on private vehicles and focus on shifting travel behaviours to active (pedestrian and cyclist) and public transport modes.

Parking

Theme 5 – Parking	Impact on street parking, narrow roads.
-------------------	---

New development is required to provide on-site parking in accordance with draft LPS 7 and the R-Codes.

The City's Parking Strategy, endorsed by Council in 2016, provides a long-term plan for the provision and management of parking within the City. The Parking Strategy outlines a detailed parking framework for the next 15 years to assist in achieving the City's goals in relation to travel demand management and sustainable transport and to ensure the existing road network amenity is maintained and improved. The City will continue to implement the Parking Strategy and to monitor street parking patterns and apply restrictions as required i.e. timed, restricted etc.

Social, service and transport infrastructure upgrades

Theme 6 – Social, service and transport infrastructure upgrades	 Increased pressure on existing public open space and community facilities.
	2. Concern for capacity of local schools.
	3. Impact on services - Power, water, sewer.
	4. Public transport improvements required.

- 1. The City's Public Open Space Strategy will be reviewed in the context of the increased population growth occurring through LPS 7.
- 2. The Department of Education noted they will continue to closely monitor the student enrolment demand and if required, engage with the City to forward plan for the educational needs of the locality.
- 3. Servicing agencies are aware of the population and dwelling growth proposed as part of LPS 7. Servicing agencies will use the LPS 7 to inform their forward planning to upgrade their infrastructure as required. Changes to a local planning scheme do not necessarily cause development to occur immediately, and new development is likely to occur incrementally. As part of the development approval process, applicants are required to upgrade relevant infrastructure commensurate with the scale of development proposed. Feedback from State agencies and service providers is discussed later in this report.
- 4. The Strategy and ITP both include actions to advocate to State Government and public transport providers to improve public transport frequency and connectivity to and within the City.





Other matters

Theme 7 - Other matters	1. Decline in property values	
	2.	Burch Street Car Park
	3.	Manning Senior Citizens Centre

- 1. Property values are not a planning matter and are outside the scope of LPS 7.
- 2. Concerns were raised in relation to the proposed local reservation assigned to the Burch Street Car Park. The Civic and Community local reserve, with additional use for 'Car park' permits the site to continue operation as a public car park. Any future changes to the use of the site are subject to Council determination.
- 3. Concerns were raised in relation to potential loss of the Manning Senior Citizens, Men's Shed and associated carpark as a result of proposed zoning and density of the subject site. There are no plans to remove or repurpose the Manning Senior Citizens Centre/Men's shed. The zoning and density of the site simply provides the opportunity for longer term planning. Any future development would need to consider any lease obligations for the Manning Senior Citizens or the Manning Men's Shed and would be subject to Council approval.

Consultation

Theme 8 - Consultation	Inadequate consultation
------------------------	-------------------------

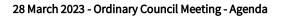
Consultation was carried out over 90 days in accordance with legislative requirements. Consultation methods went beyond the minimum requirements of the Regulations and included a letter mail out to all residents and property owners in the City, a dedicated LPS 7 webpage on YSSP, online feedback form, a dedicated email address, five community information sessions, newspaper advertisements, banner signage, social media posts, displays at the City's Civic Centre and libraries and much more, as detailed above.

Specific issues raised within Growth Areas

As discussed above, the LPS 7 feedback form was structured so that targeted feedback could be provided on each growth area across the City. The table below summarises the number of comments received on each growth area.

Grov	vth Area	Number of comments
1.	Bentley/Curtin Specialised Activity Centre	40
2.	Canning Highway Places 3, 4 and 5	92
3.	Henley/Canavan Urban Corridor	35
4.	Manning Road Urban Corridor	53
5.	Angelo Street Neighbourhood Centre	63

Table 2- Growth Area comments





6.	Preston Street Neighbourhood Centre	55
7.	Welywn Neighbourhood Centre	40
8.	Canning Highway Places 1 and 2	34
9.	Waterford Triangle	24
10.	South Perth Activity Centre & Canning Bridge Activity Centre	58

The specific themes and issues which were raised for each growth area, which are not already captured by the common themes and issues above, are discussed below.

1. Bentley/Curtin Specialised Activity Centre

Concerns were raised in relation to future building height for land in Technology Park. The Bentley-Curtin Specialised Activity Centre Structure Plan (BCSACSP) was approved in 2018 and guides future development of this growth area. The BCSACSP contains indicative building height considerations, with detailed requirements to be contained within future precinct planning documents for the area. It is noted that development of any future precinct plan will include community consultation. Concerns were also raised in relation to loss of trees in the Technology Park area and foraging sites for cockatoos. As part of implementation of the BCSACSP, further environmental investigations will be undertaken which will include vegetation studies relating to roosting and foraging sites for Carnaby's and Forest Red Tailed Cockatoos.

2. Canning Highway Places 3, 4 and 5

Concerns raised in this growth area relate to traffic, parking, tree preservation, built form impacts and density/density transitions which have been discussed above under the 'Themes and issues raised across all submissions' section.

A number of submissions queried anticipated timeframes for the widening of Canning Highway. Some submissions noted that widening should occur prior to density increases.

Main Roads WA advised the City that the upgrade and widening of Canning Highway is not in the Main Roads current four year forward estimated construction program. All projects not listed are considered long term. The density proposed by draft LPS 7 is not reliant on the Canning Highway Road widening.

3. Henley/Canavan Urban Corridor

The Strategy includes an action to identify opportunities for medium density development of at least R30 adjacent to the urban corridor along Henley Street and Canavan Crescent between Ley Street and Manning Road, Como. The increased density is intended to reinforce the role of these roads as 'urban corridors' at a density commensurate with the principles of transit-oriented development. As such, draft LPS 7 proposes all properties within 100m of Henley/Canavan Urban Corridor to be increased from R20 to R30. The proposal represents the minimum changes necessary to achieve the actions of the Strategy. No modifications are therefore proposed to this growth area.



4. Manning Road Urban Corridor

Several submissions queried the difference in transition densities between the northern and southern sides of Manning Road. Specifically, that the northern side of Manning Road transitions from R60 to R30 on Pether Road, whereas the R60 properties fronting the southern side of Manning Road transition to R50 for properties on the northern side of Downey Drive. The density transitions proposed under draft LPS 7 align with the density transitions identified in the Strategy.


A key issue raised for the growth area relates to the increasing number of vehicles directly accessing Manning Road from future developments, which would result in additional pedestrian and vehicle conflict points and slowing of traffic. Modifications are proposed in response to submissions, to implement a new Special Control area (SCA) to rationalise the number of vehicle access points in street blocks with direct frontage to Manning Road. The SCA is proposed to operate in the same way as the proposed SCA for Canning Highway and will require the preparation and approval of a Local Development Plan which will demonstrate reduction of the existing crossovers to Manning Road in the street block. The application of the SCA to Manning Road is also supported by Main Roads as part of their submission on draft LPS 7.

It is noted that the submission from the Department of Transport recommended that the density increases in the Manning Road Urban Corridor Growth Area be delayed until a clear role for public transport in the relevant section of Manning Road can be confirmed. The justification provided for this request was that Manning Road west of Canavan Crescent is no longer served by any bus route and is also not an obvious route for mid-Tier transport. The City does not support this request for the following reasons:

- Manning Road is identified for increased density by the Strategy, consistent with the State Government's Central Sub-Region Planning Framework;
- Manning Road is an urban transport corridor in proximity to the Canning Bridge Train Station and Curtin University and is an appropriate location to accommodate additional population and housing;
- Properties on the northern side of Manning Road are largely within a walkable catchment of the bus route on Canavan Crescent;
- The City's planned Canning Bridge to Curtin Bike Link will run through the northern side of the growth area and will service the area with a high-quality active transport route;
- In relation to the planned density increases to Manning Road Urban Corridor, PTA advises that this may require future planning and changes to the existing bus network in the area. Given PTA have advised that when the Canning Bridge Bus Interchange is delivered, modifications to the bus network will be made to provide for greater connectivity to Canning Bridge Station, this is an appropriate opportunity to evaluate provision of public transport for this section of Manning Road.

5. Angelo Street Neighbourhood Centre

Concerns were raised in relation to the impact of density changes on the village feel and character of the area. As noted above, change is anticipated to be gradual and will be guided by provisions within the State and local planning framework. The recently released Medium Density Code will guide the majority of new residential development within the growth area and will provide good quality medium density development outcomes.



As noted above, as part of the development of the new local planning policy framework for draft LPS 7, the potential for a wider application of existing character and streetscape policies can be investigated.

6. Preston Street Neighbourhood Centre

Amendment 63 to TPS 6 was approved in June 2021 which introduced specific site requirements for the Como (Cygnet) Theatre and adjoining properties in the street block, and some adjacent properties. The requirements have been carried over to draft LPS 7 with minor changes. Concerns were raised in submissions largely in relation to the building heights approved under Amendment 63. Given the amendment was recently approved by the Minister, modifications to reduce the identified building heights are not supported.

Concerns were also raised in relation to the proposed density code for the sites subject to Amendment 63. These sites were advertised with a R-AC3 density code which corresponds to a six storey building height limit which is inconsistent with the development provision for building height in the Scheme. A minor modification is proposed to the density code of those properties subject to Schedule B Additional Site Requirements No. 13 (ASR13) requirements, to an 'R-AC0' density. This aligns the density code approved under Amendment 63 which applies currently within TPS 6 and provides greater consistency with the applicable building height requirements.

7. Welywn Neighbourhood Centre

A key theme raised for the Welwyn Neighbourhood Centre was on-street parking issues, particularly around the Welwyn Avenue Shopping Centre. As above, the City will continue to implement the Parking Strategy and to monitor street parking patterns and apply management restrictions as required i.e. timed, restricted etc.

8. Canning Highway Places 1 and 2

Amendment 57 (approved June 2021) to TPS 6 implemented the density increases identified for Canning Highway Places 1 & 2 within the Strategy and were carried over into draft LPS 7. The only modifications proposed to draft LPS 7 for this growth area relate to two mapping errors which applied the incorrect density and/or zoning to a small section of properties on Cliffe Street/Canning Highway and Collins Street. These are proposed to be corrected and are detailed in the Schedule of Modifications in **Attachment (a)**.

9. Waterford Triangle

Amendment 59 (approved March 2020) & Amendment 60 (approved May 2020) to TPS 6 implemented the density increase identified by the Strategy and were carried over into draft LPS 7. Comments on this growth area largely related to tree preservation which has been addressed above. No modifications are proposed to draft LPS 7 for this growth area.

10. South Perth Activity Centre & Canning Bridge Activity Centre

Concerns were raised in relation to the building height limits in the South Perth Activity Centre. Specifically, that the building height limits which are in 'storeys' do not provide certainty in relation to anticipated future built form.

Amendment 61 to TPS 6, which introduced new planning requirements for the South Perth Activity Centre Plan area, was approved in December 2021. Prior to approval, the Minister directed the City to modify the building height limits applicable for each Typology from 'metres' to the equivalent height in 'storeys'. Although height requirements have been implemented in 'storeys', it should be noted that each proposal must still be assessed against the relevant planning requirements on its merits.

Page 40 of 80





Therefore, floor to ceiling heights (and overall building height) will be assessed having regard to a variety of considerations (including topography of site, neighbouring development context, established streetscape, building massing etc.).

Given Amendment 61 was recently approved, and is currently operational within TPS 6, modification to change the text to an earlier version of the amendment is inconsistent with orderly and proper planning and is not supported.

It is noted, the development requirements for the Canning Bridge Activity Centre are contained within the respective Activity Centre Plan. Therefore, no changes can be proposed as part of the draft LPS 7 process.

Responses to issues raised in relation to specific properties

Many submissions raised issues or requested modifications for specific individual properties. Table 3 below summarises the issues raised for each property or requested modifications and the City's response. Note that the Schedule of Submissions in **Attachment (b)** details officer responses to all submissions received. The summary below does not capture all submissions received.

No.	Submission No.	Property Address	Issue/Request Raised	Officer Response
1	349	Lot 60 (No. 26) Fortune Street, South Perth (South Perth Hospital)	Requests change of land use permissibility for 'Consulting Rooms' and 'Medical Centre' currently listed as 'X' uses in the Private Community Purpose zone.	Support. Medical Centre is proposed to be modified to an 'A' use in the Private Community Purpose zone. Support. Modification proposed for 'Consulting rooms' to be listed a 'D' Additional Use for the site.
2	397	Waterford Plaza	Requests following change to land use permissibility within Neighbourhood Centre Zone: Liquor Store - Large' as 'D' or 'A' 'Service Station' and 'Tavern' as 'D' land uses.	Support modification of Tavern from 'A' to 'D'. Support modification of Service Station from 'X' to 'A'. Do not support modification to 'Liquor Store - Large' permissibility.

Table 3 – Issues raised for specific properties



3	450	Lot 18 (No.90) McDonald Street, Como	Proposed Private Community Purpose zone under draft LPS 7. Requests Residential zone with R60 density.	Support modification to Residential Zone with 'R50' density.
4	419	Penrhos College	Requests modifications to ASR5 requirements relating to building height and setbacks. Request minor amendment to educational establishment definition to include boarding facilities.	Support in part. Modifications proposed to building height and street setback requirements. Modification to Educational establishment definition supported.
5	422	Hall and Prior Aged Care - Lot 1 (No. 18) Ley Street, Lot 120, (No 4) Kelsall Street, and Lot 1853 (No. 3) Bickley Crescent, Como	Currently Residential R20 under TPS 6. No change proposed under draft LPS 7. Requests R80 density.	Not supported. Inconsistent with Local Planning Strategy.
6	423	Regis Aged Care - Lot 20 (Nos. 36- 42) Talbot Avenue, Como	Currently Residential R20 under TPS 6. Proposed Local Centre R40 under draft LPS 7. Requests Local Centre R60.	Not supported. Proposed R40 density appropriate for this local centre context.
7	431	Lot 200 (No.16) and Lot 10 (No.201) Preston Street ('the Como Theatre') and 8Lot 51 (No.25), Lot 80 (No.19) and Lot 79 (No.17) Preston Street, Como	 Request 'R-AC0' density for subject lots. Requests reference to application to discretion for building height and rear setbacks. Requests clarification to boundary wall provisions. 	 Supported. Not supported. Schedule B is subject to Clause 34 of the draft LPS 7 in relation to variations. Supported.
9	426	Wesley College	 Requests inclusion of adjoining Residential zoned properties (owned by Wesley) within Private 	 Support Nos. 8 & 12 Leane Street & Nos. 98 & 100 Angelo Street zoned Private



			 Community Purpose zone. 2. Requests 2 storey (8m) height limit within 10m from any lot boundary. Requests 7 storeys (28m) beyond 10m setback. 3. Requests inclusion of Clause 6.2A Special Provisions for Pre-Scheme Developments from TPS 6 be included within draft LPS 7. 4. Seek clarification of Parking requirements. 5. Seek modification of Educational Establishment Use to include 'Boarding'. 	 Community Purpose. Modification to building height limits not supported. Inclusion of Pre- Scheme Development clause for non-residential development supported. Parking has been modified for the Private community purpose zone to be in accordance with a parking needs assessment. Support modification to
10	441	No. 83 and 85 Angelo Street and No. 1 Waverley Street, South Perth	Requests Neighbourhood Centre Zone for No. 1 Waverley. Requests 8 storey height limit applicable to all sites.	definition of Educational Establishment. Support Neighbourhood Centre zone with R50 density for No. 1 Waverley. No changes are supported for the Angelo Street sites. 8 Storey building height is not supported.
11	196	Lot 85 (No. 58) Angelo Street	Currently R50 under TPS 6. Proposed R-AC4. Requests R-AC3 density. Requests mechanism to prepare Precinct Structure Plan or Local Development Plan for Neighbourhood Centre Zone.	Not supported. Request is considered ad-hoc application of the R- AC3 density. Clause 32 provides for a planning instrument to vary the default non-residential requirements.



12	309	101 South Perth Esplanade	Requests 10 storey height limit for subject site.	Not supported. Proposed building height inappropriate for location.
13	436	No. 91, 99 & 101 South Perth Esplanade, South Perth	Requests modification to draft LPS 7 to exempt land fronting South Perth Esplanade between Mends Street and Sir James Mitchell Park (Low typology) from complying with the tower floorplate coverage requirements.	Supported in part. Modify ACR2, Provision 5 'Development Requirements for New Development', Element 5 'Tower Maximum Gross Floorplate Area' to include a provision to permit a 50% maximum gross floorplate area where the Primary building height limit is to apply; and 40% maximum gross floorplate area where the Tier 1 building height limit is to apply for the subject lots.
14	155, 357, 377, 380, 398, 417, 434	12 Mill Point Road	Requests change from 'Low' typology to 'Medium' typology.	Support. Consistent with South Perth ACP. Support justifications provided in support of change.
15	353	Nos. 154, 156, 158, 160 and 162 Douglas Avenue, Kensington.	Currently R15 under TPS 6. Proposed R15 under draft LPS 7. Requests R60 density.	Not supported. Sites are located outside of the growth area. Inconsistent with Strategy.
16	15, 144, 327, 329	Lots fronting Mill Point Road, bound by Way Road and Hovia Terrace, South Perth	Currently R15 under TPS 6. No change proposed under draft LPS 7. Request R40 density for the street block.	Supported. Provides consistency with remainder of Mill Point Road.
17	388	No. 32 Jubilee Street, South Perth	Currently R40/60 under TPS 6. Proposed R60 under draft LPS 7.	Density modification not supported.



			Requests R100 density and modification to setback and open space requirements.	Support modification to ASR3 setback and open space requirements.
18	421	Nos. 21, 21a and 22b Alston Avenue, Como, as well as Nos. 239 and 241a Coode Street, Como	Currently R20/30 under TPS 6. Proposed R60 under draft LPS 7. Requests R80 density.	Not supported. Proposed R60 provides appropriate transition, streetscape and development outcomes for this locality.
19	427	No. 14 and 16 King Edward Street, South Perth	Currently R50 under TPS 6. Proposed R40 under draft LPS 7. Requests R50 density.	Not supported. R40 maintains existing 2 storey height limit and ensures appropriate interface to adjoining R15 properties.
20	404	Nos 254, 256, 258 and 260 Mill Point Road, South Perth	Currently Local Commercial and Residential zone with R15 density under TPS 6. Proposed Local Centre R40. Request R80 density.	Not supported. Support modification of the street block to R60 density.
21	36, 45	No. 3 Monash Avenue, Como	Currently R15 under TPS 6. Proposed R20 under draft LPS 7. Requests R50 density.	Not supported. Inconsistent with Strategy.
22	84, 469	Street block bound by Park Street, Saunders Street, Baldwin Street and Cale Street	Corner lots proposed R40, remaining lots proposed R20 under draft LPS 7. Requests R40 density for all lots in the street block.	Not supported. Support modification of R20 lots to R30 consistent with Strategy.
23	91	Lots bound by McDonald Street, Gardner Street, Hazel Street and South Terrace proposed R15.	Currently R15 under TPS 6. No change proposed under draft LPS 7. Requests R25 density.	Not supported. R15 density proposed to remain in response to submissions.



24	221	No. 110 Gardner	Currently R15/25 under	Not supported. In
		Street, Como	TPS 6.	response to submissions, density to
			Proposed R15 under draft LPS 7.	remain R15.
			Requests R30 density.	
25	158	No. 5 Redmond Street, Salter Point	Currently R15/20 under TPS 6. Proposed R20 under draft LPS 7.	Not supported. Inconsistent with Strategy.
			Requests R25 density.	
26	8	No. 3 & 5 Rea Street, South Perth	Currently R15 under TPS 6. Proposed R15 under draft LPS 7.	Not supported. Inconsistent with Strategy.
			Requests R25/40 density.	
27	76	Lots bound by Ednah Street, Labouchere Road, Thelma Street and Mary Street proposed R40	Currently R20/30 & R30/40 under TPS 6. Proposed R40 under draft LPS 7. Requests R50 density.	Not Supported. The Strategy identifies the area as being 'up to R50'. The proposed R40 density is considered appropriate transition.
28	135, 140	No. 31 Angelo Street, South Perth	Currently R25 under TPS 6. Proposed R40 under draft LPS 7.	Not supported. Inconsistent with Strategy.
			Requests R50 density.	
29	332	No. 10 Challenger Avenue, Manning	Currently R20 under TPS 6. No change proposed under draft LPS 7. Requests R50 density.	Not supported. Inconsistent with Strategy.
30	341	No. 8A Howard Parade, Salter Point	Currently R20 under TPS 6. No change proposed under draft LPS 7. Requests R30 density.	Not supported. Inconsistent with Strategy.
31	370	Area bounded by Eleanor Street, Morrison Street, Brittain Street and Axford Streets	Currently R20 under TPS 6. No change proposed under draft LPS 7. Requests R30 density.	Not supported. Inconsistent with Strategy.



32	379	No. 12 Moresby Street, Kensington	Currently R50 Proposed R40 under draft LPS 7. Requests R50 density.	Not supported. Proposed R40 provides for same 2 storey building height as permitted under TPS 6.
----	-----	---	---	--

Government Agencies and Utility Providers

The City received submissions from State Government agencies and utility service providers. The comments received are summarised below. The detailed feedback and officer responses to submissions from State Government agencies and utility service providers are contained within **Attachment (b)** – Schedule of Submissions.

1. City of Canning

Supports the higher densities proposed along Manning Road and Canning Highway which are considered in keeping with modern planning principles. Notes newer housing stock along Manning Road means fewer development opportunities in the short term. The City is keen to explore a jointly funded Manning Road reservation study to explore the required reservation to accommodate the Mid-Tier Transport Network.

2. Department of Biodiversity Conservation & Attractions

Recommends that the Swan Development Control Area (DCA) should be identified as an advisory note on the planning scheme maps. Notes the proposed higher residential densities and increased population will require additional demands for recreational development close to foreshore areas. Recommends that the local planning framework be supported by the development of a Foreshore Interface Strategy.

3. Department of Communities

Recommends that the City establish broad housing diversity provisions which address the Local Planning Strategy targets which will apply to all growth areas. Supports all proposed changes affecting properties under its ownership. Supports the decision to remove the current restriction of Multiple Dwellings within R40 coded areas.

4. Department of Education

Notes that residential growth and resultant student population must be balanced with public school provision in the locality. The Department will continue to closely monitor the student enrolment demand and if required, engage with the City to forward plan for the educational needs of the locality in line with the Western Australian Planning Commission's Operational Policy 2.4 – Planning for School Sites.

5. Department of Fire Emergency Services

Notes that any changes to draft LPS 7 provisions relating to bushfire prone areas should be considered against applied State Planning Policy 3.7 – Planning in Bushfire Prone Areas and may require the preparation of the Bushfire Management Plan in accordance with the policy.

6. Department of Planning, Lands and Heritage - Historic Heritage Conservation

Requests the wording of Schedule B Clause 1(f) be amended to better reflect consistent language contained in the *Heritage Act 2018*, and requests the substitution of specific wording "integrity" in Schedule C, Part 7, Clause 7.4.



7. Department of Transport

Notes parking provisions are not underpinned by parking management plans for each growth area. Requests amendments to parking rates for shop and office uses. Requests maximum parking allowances are applied to residential and non-residential development. Notes section of Manning Road west of Canavan Crescent is no longer served by any bus route. Requests delay to density increase until a clear role for public transport in the relevant section of Manning Road can be confirmed.

8. Department of Water and Environmental Regulation

Requests inclusion of 'resource recovery centre', 'waste disposal facility' and 'waste storage facility' uses within LPS 7. Notes LPS 7 does not include reference to retaining and enhancing urban tree canopy, with the exception of significant trees listed on a register under heritage protection. Actions to promote, retain and enhance urban tree canopy more broadly than significant trees would have multiple beneficial outcomes for the City of South Perth. The Department recommends that the City of South Perth considers adopting the principles and actions of Better Urban Forest Planning.

9. Development WA

Recommends modification to the wording of the ACR3 provisions which apply to land coded RAC-0 within the Bentley-Curtin Specialised Activity Centre Plan area to facilitate development of a future precinct structure plan.

10. Main Roads WA

Supports Special Control Areas related to vehicular access and other transport related matters. Recommends prior to any increase in density alongside Canning Highway or Kwinana Freeway a TIA (Transport Impact Assessment) or Transport Study to determine the impact upon the road and movement network. Notes the upgrade and widening of Canning Highway is not in Main Roads current 4 year forward estimated construction program. All projects not listed are considered long term.

11. WaterCorp

Requests City to refer development proponents to the Corporation early in the development process to obtain advice on the available capacity to serve proposed development and to identify any water reticulation mains upgrades to be undertaken as part of the development.

Modifications to Scheme Text

A number of modifications are proposed to draft LPS 7 text to:

- a) address to issues raised in submissions;
- b) resolve technical issues with the text;
- c) improve flow, clarity and readability.

A summary of key recommended text modifications is provided below and is detailed in full at **Attachment (a)** – Draft Local Planning Scheme No. 7 - Schedule of Text and Map Modifications. To assist in understanding the modifications, an annotated and tracked changes version of the modified draft LPS 7 is provided at **Attachment (c)**.



1. Aims of Scheme

The aims of the scheme have been amended to include an additional aim relating to natural environment. The modification is made in response to submissions and aligns with the City's goals to retain urban tree canopy.

2. Car Parking

Modifications are proposed to the Car Parking provisions applicable to non-residential development contained within Clause 32(6). The summary below provides justification for each of the changes proposed to the Table.

Zone names

Prior to advertising, the WAPC modified the names of 'Commercial', 'Local Commercial' and 'Private Clubs, Institutions and Places of Worship' Zones. The zones are now named 'Neighbourhood Centre', 'Local Centre' and 'Private Community Purpose', respectively. These name changes were not updated in the car parking table prior to advertising and therefore need to be modified for consistency.

• Land Use categories

Prior to advertising, the WAPC modified the zoning table to remove the land use categories. This means that the 'non-residential uses (Short-term accommodation)' and 'Non-residential uses (Civic, community, clubs and institutions)' land use categories contained within the car parking table no longer apply.

It is noted that the 'Civic, community, clubs and institutions land use' category essentially reflects the predominant uses found in the 'Private Community Purpose' zone. These are all appropriately addressed through a parking needs assessment. Therefore the zone requirements applicable to the Private Community Purpose zone is proposed to be modified to 'in accordance with a parking needs assessment'.

• Specific land uses

Office

In 2019, the Australian Government Office Occupancy Report estimated that the employment density of office space in Western Australia is about 27.5 m² (NLA) per employee. In addition, only about 80% of employees attend work at the same time (work from home, meetings, leave etc.). This implies that a parking supply rate of 1 space per 34.4 m² would be sufficient to cater for all employee parking demand at 100% driving mode share. Adding in the 6% visitor parking demand creates a baseline of 1 space per 32.3m². A mode share of 70-75% car-as-driver for office employees should be easily achievable in South Perth in almost any location, and as such a minimum parking provision rate of 1 space per 50 m² NLA is proposed. Based on employee density 1 per 50 m² NLA and 30% employee bicycle mode share, this equates to 1 per 150 m² for staff. A rate of 1 per 500 m² NLA is proposed for visitors.

Restaurant/Café and Tavern

Standard rates for restaurant uses yield approximately 1 seat per 1.5m² of serving area, which usually comprises only 50-60% of the total NLA. The recommendation from the NSW Roads and Traffic Authority (RTA) Guidelines for Traffic Generating Development is to assume that peak occupancy is only 85% of capacity for the purpose of parking and trip generation. This results in an approximate occupancy rate of 28-34 customers per 100 m² (NLA).



Using an average vehicle occupancy of 2.5 per car suggests that customer parking demands could be in the range of 11.2-13.6 spaces per 100 m² (NLA), assuming a 100% driving mode share. A rate of 1 space per 25m² (NLA), which is considered sufficient to accommodate employee parking and the majority of customer demand on-site.

Child care premises

Specific rates are proposed for the Child care premises land use. The needs of childcare facilities are related primarily to staff, with a small demand for short-stay parent parking. RTA Guide to Traffic Generating Developments identifies some representative metrics for parking behaviour at childcare centres based on local observations, with a peak demand for parking of 0.23 bays per child (including staff), and an average duration of stay of 6.8 minutes. The WAPC's draft Position Statement: Child Care Premises recommends a parking rate of 1 space per 5 places. which is generally in-line with RTA estimates. A rate of 1 per 4 children is therefore proposed.

3. Pre-scheme development

Clause 6.2A of TPS 6 provides special provisions for pre-scheme developments. In particular, it provides for additions and alterations to pre-scheme development to occur provided any proposed external walls do not extend higher than the highest point of any external wall of the pre-Scheme development. This provision is proposed to be carried over into draft LPS 7 within Clause 32 to address a submission received from Wesley College.

4. Ground floor activation

Multiple dwellings are listed as 'P' permitted uses within the Local Centre, Neighbourhood Centre and Mixed Use zones. This means that new developments could include residential uses at ground floor within these zones. A modification is proposed to prevent Multiple Dwelling and Grouped Dwelling uses on the ground except where the use faces a right-ofway. Adaptable ground floors may be considered in appropriate locations and would be guided by the R-Codes Vol. 2.

5. Additional Centre Requirements – Bentley Curtin Specialised Activity Centre Plan

Modifications are proposed to the wording of the Additional Centre Requirements applicable to land coded R-AC0 within the Bentley Curtin Specialised Activity Centre Plan area. The wording of the provision is proposed to be amended to facilitate preparation of a precinct structure plan to implement the BCSACSP.

Building Height Policies

At its meeting held 24 August 2021, Council resolved to advertise the draft Building Height Local Planning Policy & Salter Point Escarpment Local Planning Policy concurrently with the draft LPS 7.

The Building Height Policy contains local housing objectives to guide the application of discretion to the deemed-to-comply requirements of the R-Codes with respect to building height. The policy includes matters to be given due regard including topography, context and streetscape which supplement the corresponding Design Principles of the R-Codes. It includes considerations such as access to sunlight and amenity of adjoining properties. This guidance is intended to provide for building height as currently permitted under TPS 6 in suitable contexts.

The Salter Point Escarpment Policy includes provisions relating to building height consideration of projections and assessment of significant obstruction of views.



28 March 2023 - Ordinary Council Meeting - Agenda

The policy has been prepared to carry over the way in which applications are assessed under TPS 6 for this unique area.

In July 2022, Council resolved to modify the draft policies in response to modifications made to draft LPS 7 by the WAPC. The modified policies as endorsed by Council were advertised concurrently with draft LPS 7 for 90 days. No submissions were received. The policies will be presented to Council for final endorsement following gazettal of LPS 7.

Policy and Legislative Implications

The Regulations set out legislative requirements for the preparation, consultation and adoption of a local planning scheme. Council is now at the point of considering submissions under Regulation 25 of the Regulations.

City of South Perth Process

Council must now consider all submissions received, and pass a resolution before the end of the consideration period:

- a. To support the draft scheme without modification;
- b. To support the draft scheme with proposed modification to address issues raised in the submissions; or
- c. Not to support the draft scheme.

Following a Council resolution under Regulation 25, the local government must provide the scheme documents to the Commission together with:

- a) a schedule of submissions made on the draft scheme;
- b) the response of the local government to each submission;
- c) particulars of each modification to the draft scheme proposed by the local Government in response to the submissions;
- d) if any proposed modification to the scheme was advertised
 - i. an explanation of the reasons for advertising the modification; and
 - ii. particulars of how the modification was advertised; and
 - iii. a schedule of submissions made on the proposed modifications; and
 - iv. the recommendation of the local government in accordance with regulation 26(7)(c) in respect of each submission.
- e) a copy of the resolution passed under regulation 25(3);
- f) if that resolution was a resolution under regulation 25(3)(c) a summary of the reasons why the local government does not support the draft scheme;
- g) details of any provision in the draft scheme that varies or excludes a provision set out in Schedule 1;
- h) details of any provision in the draft scheme that supplements a provision set out in Schedule 2; and
- i) any relevant maps, plans, specifications and particulars required by the Commission.



28 March 2023 - Ordinary Council Meeting - Agenda

The schedule of submissions referred to above must include:

- a) the name and address of the person making the submission;
- b) where it is relevant, a description of the property that is the subject of the submission; and
- c) the submission or a summary of the submission.

All the documents referred to above must be provided to the Commission within 21 days of passing the resolution under Regulation 25.

If the local government proposes a modification to address issues raised in submissions and the local government believes the proposed modification is significant, it may decide to advertise a proposed modification to the draft local planning scheme.

State Government Process

The WAPC must, within 120 days (or a longer period approved by the Minister) of receiving the documents provided, consider the documents and make recommendations to the Minister in respect of draft LPS 7.

The Minister is the final decision maker, and under Section 87 of the *Planning and Development Act 2005*, may:

- a) approve the local planning scheme; or
- b) require the local government to modify the local planning scheme in such manner as the Minister specifies before the local planning scheme is resubmitted for the Minister's approval; or
- c) refuse to approve the local planning scheme.

Financial Implications

There are no financial implications for this report. The preparation of draft LPS 7 is included within the 2022/23 operational budget.

Additional Information

The City received one further petition at the Council Agenda Briefing held 21 March 2023. The submission has been considered and does not amend the officer's report.

• 'LPS7 – Support To Not Rezone No.1 Waverley Street, South Perth – 46 verified signatures.



Key Risks and Considerations

Risk Event Outcome	Project Time		
	This relates to any project exceeding the project deadline. Ranging from exceeding the deadline by up to 10% to 30% and over.		
Risk rating	High		
Mitigation and actions	3 Workshops with Council and individual one on one meetings with elected members as requested to ensure clear understanding of officer recommendations ahead of full ordinary Council meeting.		

Strategic Implications

This matter relates to the following Strategic Direction identified within Council's <u>Strategic</u> <u>Community Plan 2021-2031</u>:

Strategic Direction:	Environment (Built and Natural)
Aspiration:	Sustainable, liveable, diverse and welcoming neighbourhoods
	that respect and value the natural and built environment
Outcome:	3.2 Sustainable built form
Strategy:	3.2.1 Develop and implement a sustainable local planning
	framework to meet current and future community needs

Attachments

10.3.1 (a):	Draft Local Planning Scheme No. 7 - Schedule of Text and Map Modifications
10.3.1 (b):	Draft Local Planning Scheme No. 7 - Schedule of Submissions
10.3.1 (c):	Modified draft Local Planning Scheme No. 7 with Tracked Changes
10.3.1 (d):	Modified draft Local Planning Scheme No. 7 Text
10.3.1 (e):	Modified draft Local Planning Scheme No. 7 Maps
10.3.1 (f):	Draft Tree Preservation Local Planning Policy



10.4 STRATEGIC DIRECTION 4: LEADERSHIP

10.4.1 Listing of Payments February 2023

File Ref:	D-23-11317
Author(s):	Abrie Lacock, Manager Finance
Reporting Officer(s):	Garry Adams, Director Corporate Services

Summary

This report presents to Council a list of accounts paid under delegated authority between 1 February 2023 to 28 February 2023 for information. During the reporting period, the City made the following payments:

EFT Payments to Creditors	(342)	\$2,116,490.12
Cheque Payment to Creditors	(3)	\$772.15
Total Monthly Payments to Creditors	(345)	\$2,117,262.27
EFT Payments to Non-Creditors	(69)	\$82,062.48
Cheque Payments to Non-Creditors	(17)	\$10,723.76
Total EFT & Cheque Payments	(431)	\$2,210,048.51
Credit Card Payments	(7)	\$13,030.61
Total Payments	(438)	\$2,223,079.12

Officer Recommendation

That Council receives the Listing of Payments for the month of February 2023 as detailed in **Attachment (a)**.

Background

Council has delegated to the Chief Executive Officer (CEO) the exercise of its power to make payments from its Municipal and Trust Funds. In accordance with regulation 13(1) of the Local Government (Financial Management) Regulations 1996 a list of accounts paid by the CEO is to be prepared each month and presented to the Council at the next Ordinary Meeting of the Council after the list is prepared.

Comment

The payment listing for February 2023 is included at Attachment (a).

The attached report includes a "Description" for each payment. City officers have used best endeavours to redact (in black) information of a private or confidential nature.



10.4.1 Listing of Payments February 2023

The report records payments classified as:

• Creditor Payments

These include payments by both cheque and EFT to regular suppliers with whom the City transacts business. The reference number represent a batch number of each payment.

• Non-Creditor Payments

These one-off payments that include both cheque and EFT are made to individuals / suppliers who are not listed as regular suppliers. The reference number represent a batch number of each payment.

• Credit Card Payments

Credit card payments are now processed in the Technology One Finance System as a creditor payment and treated as an EFT payment when the bank account is direct debited at the beginning of the following month.

Details of payments made by direct credit to employee bank accounts in accordance with contracts of employment are not provided in this report for privacy reasons nor are payments of bank fees such as merchant service fees which are directly debited from the City's bank account in accordance with the agreed fee schedules under the contract for provision of banking services.

Consultation

Nil.

Policy and Legislative Implications

Regulations 12 and 13(1) of the Local Government (Financial Management) Regulations 1996. Policy P602 Authority to Make Payments from the Municipal and Trust Funds.

Financial Implications

The payment of authorised amounts is within existing budget provisions.

Key Risks and Considerations

Risk Event Outcome	Legislative Breach
	Refers to failure to comply with statutory obligations in the manner in which the City, its officers and Elected Members conduct its business and make its decisions and determinations. This embraces the full gamut of legal, ethical and social obligations and responsibilities across all service areas and decision making bodies within the collective organisation
Risk rating	Low
Mitigation and actions	Monthly Financial reporting timelines exceeding statutory requirements



10.4.1 Listing of Payments February 2023

Strategic Implications

This matter relates to the following Strategic Direction identified within Council's <u>Strategic</u> <u>Community Plan 2021-2031</u>:

Strategic Direction:	Leadership
Aspiration:	A visionary and influential local government that is receptive
	and proactive in meeting the needs or our community
Outcome:	4.3 Good governance
Strategy:	4.3.1 Foster effective governance with honesty and integrity and quality decision making to deliver community priorities

Attachments

10.4.1 (a): Listing of Payments February 2023



10.4.2 Monthly Financial Statements February 2023

File Ref:	D-23-11318
Author(s):	Abrie Lacock, Manager Finance
Reporting Officer(s):	Garry Adams, Director Corporate Services

Summary

The monthly Financial Statements are provided within **Attachments (a)–(i)**, with high level analysis contained in the comments of this report.

Officer Recommendation

That Council notes the Financial Statements and report for the month ended 28 February 2023.

Background

Regulation 34(1) of the Local Government (Financial Management) Regulations 1996, requires each local government to present a Statement of Financial Activity reporting on income and expenditure as set out in the annual budget. Regulation 34(3) specifies that the nature or type classification must be used. In addition, regulation 34(5) requires a local government to adopt a percentage or value to report on material variances between budgeted and actual results. The 2022/23 budget adopted by Council on 28 June 2022, determined the material variance amounts of \$10,000 or 10% for the financial year. Each Financial Management Report contains an Original and Revised Budget column for comparative purposes.

Comment

The Statement of Financial Activity, a similar report to the Rate Setting Statement, is required to be produced monthly in accordance the Local Government (Financial Management) Regulations 1996. This financial report is unique to local government drawing information from other reports to include Operating Revenue and Expenditure, Capital Income and Expenditure as well as transfers to reserves and loan funding.

The ongoing impact of COVID-19 in conjunction with the war in Ukraine continues to cause uncertainty and supply shortages around the world, with a significant impact on world economic activities. It has resulted in steep rises in inflation worldwide including Australia. The June 2022 Perth CPI rose 7.4% from the corresponding quarter of the previous year. The September and December 2022 Perth CPI of 6% and 8.3% (corresponding quarter of the previous year) respectively confirmed the stubborn continued inflationary pressure. To curb the high inflation the RBA have announced the 10th consecutive increase in the cash rate, the latest being a further .25% in March 2023. Due to persistent continued inflationary pressures, further interest rate increases are forecasted for 2023. The current cash rate target is 3.60%, increases over the last eleven months amounted to 3.50%, exceeding initial market predictions.

In framing the Annual Budget 2022/23, the City considered the economic environment and the impact of COVID-19. The above factors impacted the legislated budget review. The review was completed and Council approved the budget review adjustments at the Ordinary Council Meeting held 28 February 2023.



10.4.2 Monthly Financial Statements February 2023

Budget review entries have been processed, budget phasing was also revised as part of the review evidenced by the lower year-to-date (YTD) variances between revised budget and actual results.

Actual income from operating activities for February year-to-date (YTD) is \$68.29m in comparison to budget of \$68.27m, favourable to budget by \$24k or 0.04%. Actual expenditure from operating activities for February is \$47.19m in comparison to the budget of \$47.30m, favourable to budget by \$107k or 0.23%. The February Net Operating Position of \$21.10m was \$131k favourable in comparison to budget.

Actual Capital Revenue YTD is \$926k in line with budget. Actual Capital Expenditure YTD is \$4.91m in comparison to the budget of \$4.92m. A variance analysis is provided within **Attachment (e)** titled Significant Variance Analysis. As described during the Budget deliberations, the estimation of Capital projects that may carry-forward from one year to the next is challenging as it is dependent on estimating the completion of work by 30 June by a contractor. As in previous years, there have been a number of Capital projects that required Budget adjustments during the midyear review process.

Cash and Cash Equivalents amounted \$74.28m, higher than the prior year comparative period. Consistent with previous monthly reports, the Cash and Cash Equivalents balance is contained within the Statement of Financial Position. In addition, further detail is included in a non-statutory report (All Council Funds).

Interest rates are improving, with banks offering average interest rates of 3.76% for investments under 12 months. The City holds a portion of its funds in financial institutions that do not invest in fossil fuels. Investment in this market segment is contingent upon all of the other investment criteria of Policy P603 Investment of Surplus Funds being met. At the end of February 2023 the City held 44.42% of its investments in institutions that do not provide fossil fuel lending. The Summary of Cash Investments illustrates the percentage invested in each of the non-fossil fuel institutions and the short term credit rating provided by Standard & Poors for each of the institutions.

Consultation

Nil.

Policy and Legislative Implications

This report is in accordance with the requirements of the Section 6.4 of the *Local Government Act 1995* and regulation 34 of the Local Government (Financial Management) Regulations 1996.

Financial Implications

The preparation of the monthly financial reports occurs from the resources provided in the annual budget.



10.4.2 Monthly Financial Statements February 2023

Key Risks and Considerations

Risk Event Outcome	Legislative Breach
	Refers to failure to comply with statutory obligations in the manner in which the City, its officers and Elected Members conduct its business and make its decisions and determinations. This embraces the full gamut of legal, ethical and social obligations and responsibilities across all service areas and decision making bodies within the collective organisation
Risk rating	Low
Mitigation and actions	Monthly Financial reporting timelines exceeding statutory requirements

Strategic Implications

This matter relates to the following Strategic Direction identified within Council's <u>Strategic</u> <u>Community Plan 2021-2031</u>:

Strategic Direction:	Leadership
Aspiration:	A local government that is receptive and proactive in meeting
	the needs of our community
Outcome:	4.3 Good governance
Strategy:	4.3.1 Foster effective governance with honesty and integrity and
	quality decision making to deliver community priorities

Attachments

10.4.2 (a):	Statement of Financial Position
10.4.2 (b):	Statement of Change in Equity
10.4.2 (c):	Statement of Financial Activity
10.4.2 (d):	Operating Revenue and Expenditure
10.4.2 (e):	Significant Variance Analysis
10.4.2 (f):	Capital Revenue and Expenditure
10.4.2 (g):	Statement of Council Funds
10.4.2 (h):	Summary of Cash Investments
10.4.2 (i):	Statement of Major Debtor Categories



10.4.3 Electors' General Meeting 2021/22

File Ref:	D-23-11319
Author(s):	Toni Fry, Governance Coordinator
Reporting Officer(s):	Garry Adams, Director Corporate Services

Summary

This report allows Council to consider the outcome of the Electors' General Meeting held Tuesday 7 February 2023.

Officer Recommendation

- 1. That the minutes of the 2023 Electors' General Meeting held Tuesday 7 February 2023 and contained in **Attachment (a)** be received.
- 2. That Council **NOTES** the decisions made at the 2023 Electors' General Meeting held Tuesday 7 February 2023 as outlined in the body of this report.

Background

The Electors' General Meeting was held at 6pm on Tuesday 7 February 2023 in the City of South Perth Council Chamber. There were approximately 35 members of the public present.

Comment

In accordance with Section 5.33 of the *Local Government Act 1995,* Council is required to consider any decisions that result from the meeting.

There was one motion moved as follows:

"Moved:Ms Maryclaire Andrews of Como.Seconded:Mr Warwick Boardman of Salter Point.

That the Annual Report for the City of South Perth for the year 2021/22, the 2021/22 Annual Financial Statements and the 2021/22 Auditor's Report, be accepted.

The Motion was put and declared CARRIED."

Consultation

In accordance with Section 5.29 of the *Local Government Act 1995*, an advertisement was placed in the Southern Gazette on 19 January 2023 and 2 February 2023, in the Peninsula Magazine that was circulated week commencing Monday 23 January 2023, on the City's website and on all notice boards in the City's Administration Centre and Libraries.

Policy and Legislative Implications

Section 5.27 of the *Local Government 1995* states that a general meeting of electors is to be held once every financial year to consider the contents of the annual report for the previous year, and consider other general business. Section 5.29 of the *Local Government Act 1995* states that local public notice must be given. Section 5.33 of the *Local Government Act 1995* states that all decisions made at an electors' meeting are to be considered at a Council meeting.



28 March 2023 - Ordinary Council Meeting - Agenda

10.4.3 Electors' General Meeting 2021/22

Financial Implications

Advertising costs were incurred and taken from the 2022/23 budget.

Key Risks and Considerations

Risk Event Outcome	Legislative Breach
	Refers to failure to comply with statutory obligations in the manner in which the City, its officers and Elected Members conduct its business and make its decisions and determinations. This embraces the full gamut of legal, ethical and social obligations and responsibilities across all service areas and decision making bodies within the collective organisation
Risk rating	Low
Mitigation and actions	Report compiled following completion of the minutes and sent to the next ordinary council meeting.

Strategic Implications

This matter relates to the following Strategic Direction identified within Council's <u>Strategic</u> <u>Community Plan 2021-2031</u>:

Strategic Direction:	Leadership
Aspiration:	A local government that is receptive and proactive in meeting
	the needs of our community
Outcome:	4.3 Good governance
Strategy:	4.3.1 Foster effective governance with honesty and integrity and quality decision making to deliver community priorities

Attachments

10.4.3 (a): Electors' General Meeting Minutes



10.5 MATTERS REFERRED FROM COMMITTEE MEETINGS

10.5.1 Audit Register Progress Report Q2

File Ref:D-23-11320Author(s):Garry Adams, Director Corporate ServicesReporting Officer(s):Garry Adams, Director Corporate Services

Summary

This report provides an update on the progress of actions included in the Audit Register. The Audit Register includes all open audit findings that have previously been accepted by the Audit, Risk and Governance Committee.

Officer Recommendation AND COMMITTEE RECOMMENDATION

Moved:	Ms Shona Zulsdorf
Seconded:	Mayor Greg Milner

The Audit, Risk and Governance Committee recommends to Council that it:

- 1. Notes the progress recorded against each item within the Audit Register in **Confidential Attachment (a)**;
- 2. Approves the findings marked as Complete (100%) in the Audit Register, to be registered as closed and no longer reported to the Committee; and
- 3. Notes the revised Strategic Audit Plan as shown at **Confidential Attachment (b)**.

CARRIED (7/0)

For: Mayor Greg Milner, Councillors André Brender-A-Brandis, Mary Choy, Blake D'Souza, Jennifer Nevard, Mr Aswin Kumar and Ms Shona Zulsdorf.

Against: Nil.

Background

The confidential Audit Register lists internal and external audit findings and describes the progress of implementing improvements and the percentage completion. This report is prepared for noting the progress and completion of findings since the last meeting.

Comment

The Audit Register contained in **Confidential Attachment (a)** presents audit outcomes by 'Finding' numbers. Any given Finding may have more than one 'Recommendation' and associated 'Agreed Management Action'.

Only when all Agreed Management Actions related to a Finding are marked as 100% complete, will the report be presented to the Audit, Risk and Governance Committee, with a recommendation that the Finding be closed.



10.5.1 Audit Register Progress Report Q2

The Audit Register has been formatted to ensure clarity as detailed below:

1. Each Finding that has more than one Agreed Management Action is represented with double lines around that entire Finding.

Example:

Finding number 65 contains three Agreed Management Actions.

- 2. Each Finding that is to be closed (i.e. 100% complete for all Agreed Management Actions) is represented by a purple 'Closed Tally' column on the right and numbered; and
- 3. All Findings that are being recommended for closure by the ARGC are filtered to the end of the register.

The ARGC is requested to recommend that Council note the progress and officer comments. In addition, it is recommended all Findings marked as complete (100%) in the Audit Register be registered as closed. All closed items will not form part of the Audit Register report for future meetings.

It is requested to note the Audit Register in Confidential Attachment (a).

Strategic Internal Audit Plan

A meeting was held with the Internal Auditors to review the strategic audit plan in the context of the updated risk register and the timing of audits with regard to available resources. The revised Strategic Audit Plan as shown at **Confidential Attachment (b)** is presented to the Audit, Risk and Governance Committee for noting.

Financial Statement Audit

The Auditor General provided a clear audit opinion for the 2021/22 financial year with one significant audit issue being the valuation of assets. This was discussed in detail at the November ARGC meeting and will be addressed in the current financial year.

Consultation

Relevant City officers have been consulted.

Policy and Legislative Implications

The Internal Audit function is considered a business improvement process that will assist in compliance with Regulation 5 of the Local Government (Financial Management) Regulation 1996 (CEO's duties as to financial management) and Regulation 17 of the Local Government (Audit) Regulations 1996 (CEO to review certain systems and procedures).

Financial Implications

The Internal Audit function (Paxon) has a budget of \$40,000 for the 2022/23 financial year, and it is anticipated that a budget of a similar amount is to be adopted for future years. Officers' effort to undertake the improvements and report on progress has not been estimated.

The External Audit function (WA Auditor General) has a budget of \$70,000 for the audit work undertaken during the 2022/23 financial year.



10.5.1 Audit Register Progress Report Q2

Key Risks and Considerations

Risk Event Outcome	Legislative Breach
	Refers to failure to comply with statutory obligations in the manner in which the City, its officers and Elected Members conduct its business and make its decisions and determinations. This embraces the full gamut of legal, ethical and social obligations and responsibilities across all service areas and decision- making bodies within the collective organisation.
Risk rating	Medium
Mitigation and actions	Quarterly reporting of progress on the Audit Register to the ARGC and Council. In the report, Officer comments on action taken and progressive completion of Actions are noted. Actions which are 100% complete are closed out and reported back to the ARGC. There is no future reporting on closed out actions.

Strategic Implications

This matter relates to the following Strategic Direction identified within Council's <u>Strategic</u> <u>Community Plan 2021-2031</u>:

Strategic Direction:	Leadership
Aspiration:	A local government that is receptive and proactive in meeting
	the needs of our community
Outcome:	4.3 Good governance
Strategy:	4.3.1 Foster effective governance with honesty and integrity and
	quality decision making to deliver community priorities

Attachments

10.5.1 (a):	Audit Register (Confidential)
10.5.1 (b):	Strategic Audit Plan (Confidential)



File Ref:	D-23-11321
Author(s):	Christine Lovett, Senior Governance Officer
Reporting Officer(s):	Garry Adams, Director Corporate Services

Summary

This report outlines the activities undertaken by the City of South Perth's (the City) Risk Management Function for the period of December 2022 to March 2023 and to provide an overview of the activities planned for the fourth quarter of the 2022/23 Financial Year.

Officer Recommendation AND COMMITTEE RECOMMENDATION

Moved:	Ms Shona Zulsdorf
Seconded:	Mayor Greg Milner

The Audit Risk and Governance Committee recommends to Council that it:

- 1. Notes the Risk Management and Business Continuity Activity Report as contained in the body of the report;
- 2. Notes the changes to the Corporate Operational Risk Register as contained within the report; and
- 3. Endorses the Strategic Risk Register as contained in **Confidential Attachment (a)**.

CARRIED (7/0)

For: Mayor Greg Milner, Councillors André Brender-A-Brandis, Mary Choy, Blake D'Souza, Jennifer Nevard, Mr Aswin Kumar and Ms Shona Zulsdorf.

Against: Nil.

Background

The Council is responsible for the strategic direction of the City. The City's Audit, Risk and Governance Committee (ARGC) is a Committee of Council in accordance with the *Local Government Act 1995* (the Act) and is responsible for providing guidance, assistance and oversight to the Council, in relation to matters which include risk management.

The responsibility of the ARGC in relation to the risk management program includes overseeing the strategic risk management process and ensuring that the administration has a robust and structured process for identifying and managing strategic risks.

This activity report outlines the risk and business continuity management activities undertaken.



Comment

Risk Management and Business Continuity Management activities for the period of December 2022 to March 2023:

1. Fraud and Corruption

Following the development of a Fraud and Corruption Control Plan an updated Fraud and Corruption Policy P694 was endorsed at the 13 December 2022 Ordinary Council Meeting.

2. Business Continuity Framework (BCF)

Work has continued on the business continuity framework and it will be finalised in the coming quarter.

The objectives and priorities of the BCF will be:

- To provide for the safety and protection of employees, customers, community and property;
- To minimise the impact on customers, community and other stakeholders;
- To protect the City's image and reputation;
- To recover and maintain critical business functions within predefined time and service levels;
- To recover and maintain critical IT systems within predefined time and service levels;
- To minimise environmental impacts;
- To minimise potential economic loss from the failure to conduct normal business; and
- To prevent regulatory breaches.

3. Internal Risk Management Committee

The Internal Risk Management Committee (IRMC) met on 2 February 2023 at which time the Operational Risk Register was presented for review.

The following two risks having been identified and/or reviewed as having a high risk rating. In accordance with the requirements of the Risk Management Framework 2021 these risks are presented to the Audit, Risk and Governance Committee for review.

These risks relate to the availability of contractors or staff to carry out required activities to meet the expectations of our community. While the residual rating of the risks are high, it is considered that all available mitigation strategies are in place to reduce the outcome of this risk impacting the City's community.

Where necessary, key communication methods are utilised to inform our community of any delays/interruption to the expected delivery of a project or service.

i. <u>Corp Risk 5.0</u> <u>Dependency on contractors to deliver key project/services.</u>

Outcome: Service Interruption

The recent contractor/employment environment resulted in the residual likelihood of this risk event occurring being reassessed in October 2022 from Unlikely to Possible.



The City's Risk Assessment and Acceptance Criteria as detailed in Policy P695 Risk Management the Measures of Likelihood are:

Measures of Likelihood			
Level	Rating	Description	Frequency
5	Almost Certain	The event is expected to occur in most circumstances (>90% chance)	More than once per year
4	Likely	The event will probably occur in most circumstances (>50% chance)	At least once per year
3	Possible	The event should occur at some time (>10% chance)	At least once in 3 years
2	Unlikely	The event could occur at some time (>5% chance)	At least once in 10 years
1	Rare	The event may only occur in exceptional circumstances (<3% chance)	Less than once in 15 years

⁽Source – Department of Local Government – Risk Management Resources March 2013)

The City incurred some service delays in late 2022, therefore it is considered a likelihood of 'Likely' (could occur at least once per year) would be more accurate assessment of this risk in the current market.

While the likelihood has been increased from Possible to Likely, the overall risk rating remains at a High Level.

<u>Controls</u>

- Robust supplier selection
- Use of WALGA preferred suppliers
- Procurement Management provided by the Finance Services Business Unit
- Relationship management

ii. Corp Risk 5.4 Employee attraction and retention

Outcome: Service Interruption

Due to the employment environment, the residual likelihood of this risk event occurring was reassessed from Unlikely to Possible in October 2022. The residual likelihood of this risk occurring remains as Possible with the risk rating remaining as High.

<u>Controls</u>

Established Corporate policies, management practices, procedures and strategies including:

- Flexible working arrangements and working from home arrangements
 Learning and development opportunities
- Equal Opportunity Employer Phased retirement



Health and Wellbeing
 Reward and Recognition Program
 Program for employees

Framework

Framework

Learning & Development

- Superannuation benefits
 Performance Management
- Annual performance reviews
 - Workforce Plan Secondment opportunities.
- Mentorship program and internal training to staff so they are interchangeable, as required.
- Advertised positions to be reviewed against the current market, so that position description is aligned with the offered remuneration package, including market supplements.

iii. Reassessment from High to Moderate

Corp Risk 5.8 Reliant on a single resource as IT network administrator which includes cyber security monitoring.

Based on the employment of an ICT Coordinator the residual likelihood of this risk event occurring has been reassessed from Likely to Possible. This has resulted in the risk rating being reduced from High to Moderate.

The name of this risk has been amended to 'Appropriate resources to administer the IT network which includes cyber security monitoring'.

4. Strategic Risk Register

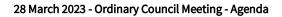
The Strategic Risk Register (register) has been developed in consultation with the City's Elected Members and external members of the Audit Risk and Governance Committee (the Committee). The register was last endorsed by Council at the March 2022 Ordinary Council Meeting.

The Strategic Risk Register, as contained in **Confidential Attachment (a)**, has been updated to reflect the City's current environment with all amendments being highlighted in red text.

This updated register is presented to ARGC for review and recommendation to Council for endorsement.

The following Risk Management and Business Continuity Management activities are planned (subject to the availability of organisational officers) for the period ending June 2023:

Risk Management Activities	Expected Outcome
Operational risks to be reviewed on a quarterly basis	The City's Corporate Operational Risk register to be as current as reasonably practicable.
Development of further fraud and corruption training.	Increased knowledge within the City's business units in order further protect





	resources, information and safeguard the integrity and reputation of the City.
Business Continuity Plans to be reviewed on a quarterly basis	The City's Business Continuity Plans to be as current as reasonably practicable.
Updated Management Practice M695 Risk Management to be rolled out across all Business Units.	Sound risk management practices and procedures to be further integrated into the City's strategic and operational planning process and day to day business practices.
Implement training program for identified staff	Provide support and guidance to staff ensuring they have familiarity with the City's risk management practices.

Consultation

Relevant City officers were consulted in order to identify and review all risks across all City operations.

Policy and Legislative Implications

Reg 17 (1) (a) Local Government (Audit) Regulations 1996

- 17. CEO to review certain systems and procedures
 - (1) The CEO is to review the appropriateness and effectiveness of a local government's systems and procedures in relation to
 - (a) risk management

Financial Implications

Nil.

Key Risks and Considerations

Risk Event Outcome	Legislative Breach
	Refers to failure to comply with statutory obligations in the manner in which the City, its officers and Elected Members conduct its business and make its decisions and determinations. This embraces the full gamut of legal, ethical and social obligations and responsibilities across all service areas and decision making bodies within the collective organisation
Risk rating	Low
Mitigation and actions	Continuous review and improvement in relation to all Risk Management activities.

Strategic Implications

This matter relates to the following Strategic Direction identified within Council's <u>Strategic</u> <u>Community Plan 2021-2031</u>:

Strategic Direction:	Leadership
Aspiration:	A local government that is receptive and proactive in meeting
	the needs of our community
Outcome:	4.3 Good governance
Strategy:	4.3.1 Foster effective governance with honesty and integrity and
	quality decision making to deliver community priorities

Attachments

	10.5.2 (a):	Strategic Risk Register (Confidential)
--	-------------	--



10.5.3 Compliance Audit Return

File Ref:	D-23-11322
Author(s):	Bernadine Tucker, Manager Governance
Reporting Officer(s):	Garry Adams, Director Corporate Services

Summary

This report provides the City's response to the Department of Local Government, Sport and Cultural Industries 2022 Compliance Audit Return.

Officer Recommendation AND COMMITTEE RECOMMENDATION

Moved:	Ms Shona Zulsdorf
Seconded:	Mayor Greg Milner

That the Audit, Risk and Governance Committee recommends to Council that it:

- Adopts the Department of Local Government, Sport and Cultural Industries Compliance Audit Return for the period 1 January 2022 to 31 December 2022 as contained in Attachment (a); and
- 2. Authorises the certification to be jointly completed by the Mayor and Chief Executive Officer in accordance with Regulation 15 of the Local Government (Audit) Regulations 1996.

CARRIED (7/0)

For: Mayor Greg Milner, Councillors André Brender-A-Brandis, Mary Choy, Blake D'Souza, Jennifer Nevard, Mr Aswin Kumar and Ms Shona Zulsdorf.

Against: Nil.

Background

The City is required to carry out an annual audit of statutory compliance in accordance with Regulation 14 of the Local Government (Audit) Regulations 1996. The Department of Local Government, Sport and Cultural Industries distributed a Compliance Audit Return for the period 1 January 2022 to 31 December 2022 which focused on those areas considered high risk in accordance with the *Local Government Act 1995* and associated regulations.

Comment

The 2022 Compliance Audit Return contained the following compliance categories:

- Commercial Enterprises by Local Governments;
- Delegation of Power/Duty;
- Disclosure of Interest;
- Disposal of Property;
- Elections;
- Finance;
- Integrated Planning and Reporting;
- Local Government Employees;

28 March 2023 - Ordinary Council Meeting - Agenda



10.5.4 Annual Review of Council Delegations

- Official Conduct;
- Optional Questions; and
- Tenders for Providing Goods and Services.

Each section of the 2022 Compliance Audit Return was completed by the relevant business unit.

Consultation

The 2022 Compliance Audit Return was circulated to the relevant Business Unit Managers.

Policy and Legislative Implications

In accordance with Regulation 14 of the Local Government (Audit) Regulations 1996 the completed 2022 Compliance Audit Return is to be reviewed and the results presented to Council. Following Council's adoption, the 2022 Compliance Audit Return must be submitted to the Department of Local Government, Sport and Cultural Industries by 31 March 2023.

Financial Implications

Nil.

Key Risks and Considerations

Risk Event Outcome	Reputational Damage
	Deals with adverse impact upon the professional reputation and integrity of the City and its representatives whether those persons be appointed or elected to represent the City. The outcome can range from a letter of complaint through to a sustained and co-ordinated representation against the City and or sustained adverse comment in the media.
Risk rating	Low
Mitigation and actions	The City has strong controls in place for the Compliance Audit Return

Strategic Implications

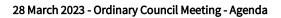
This matter relates to the following Strategic Direction identified within Council's <u>Strategic</u> <u>Community Plan 2021-2031</u>:

Strategic Direction:	Leadership
Aspiration:	A local government that is receptive and proactive in meeting
	the needs of our community
Outcome:	4.3 Good governance
Strategy:	4.3.4 Maintain a culture of continuous improvement

Attachments

10.5.3 (a):

Compliance Audit Return 2022





10.5.4 Annual Review of Council Delegations

File Ref:	D-23-11323
Author(s):	Christine Lovett, Senior Governance Officer
Reporting Officer(s):	Garry Adams, Director Corporate Services

Summary

The City has a statutory obligation under the *Local Government Act 1995* to review its Delegations each financial year. The Terms of Reference of the Audit Risk and Governance Committee include responsibility for reviewing the City's Delegations.

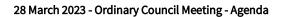
A review of the Council Delegations has been completed and is now presented to the Audit, Risk and Governance Committee for consideration and referral to Council for adoption.

Officer Recommendation AND COMMITTEE RECOMMENDATION

Moved:	Ms Shona Zulsdorf
Seconded:	Mayor Greg Milner

That the Audit, Risk and Governance Committee recommends to Council that it:

Notes that in accordance with Section 5. 46(2) of the <i>Local Government</i> <i>Act 1995</i> , the following Delegations to the Chief Executive Officer and/or City Officers as shown at Attachment (a) have been reviewed with 'no changes' being proposed:	
DC102	Community Funding Program
DC115	Granting Fee Waiver – City Reserves and Facilities
DC374	Appoint Authorised Officers for the purposes of the <i>Building Act 2011</i>
DC376	Infringement Notices under the Building Regulations 2012
DC401	Graffiti Vandalism Act – Local Government Functions
DC511	Partial Closure of a Thoroughfare for Repair or Maintenance
DC601	Preparation of Long Term Financial Plan, Annual Budget & Annual Financial Report
DC602	Authority to Make Payments from the Municipal and Trust Funds
DC603	Investment of Surplus Funds
DC607	Acceptance of Tenders/E-Quotes/Common Use Agreements
DC607B	Non Acceptance of Tenders
DC608	Acceptance of Contract Variations Relating to Tenders
	Approved by Council
DC612	Disposal of Surplus Property
DC616	Write-off Debts
DC642	Appointment of Acting CEO
DC664	Dogs – Local Government Functions
DC665	Cats – Local Government Functions
DC677	Bush Fires Act 1954 – Local Government Functions
DC678	Appointment of Authorised Officers
DC679	Administer the City's Local Law
DC684	Sealed Documents





<i>Act 1995</i> , the	Inviting Tenders or Expressions of Interest Granting Fee Concessions – Development Applications Town Planning Scheme 6 Granting Fee Waiver – Collier Park Golf Course Minor Amendments to Delegations Register and Policies accordance with Section 5. 46(2) of the <i>Local Government</i> following Delegation to the Chief Executive Officer as shown ht (b) has been reviewed with 'major changes' being
DC370 DC371 DC372	Approve or Refuse Granting of a Building Permit Approve or Refuse Granting of a Demolition Permit Grant, or Refuse to Grant Occupancy Permits or Building
DC373	Approval Certificates Approve or refuse an Extension of the Duration for Occupancy Permits or Building Approval Certificates
DC375 DC609	Issue or Revoke Building Orders Leases
	CARRIED (7/0)
-	g Milner, Councillors André Brender-A-Brandis, Mary Choy, ouza, Jennifer Nevard, Mr Aswin Kumar and Ms Shona
Against: Nil.	
	Absolute Majority Required

Background

Section 5.42 of the *Local Government Act 1995* (the Act) provides that a Council may delegate to the Chief Executive Officer (the CEO) the exercise of any of its powers or the discharge of any of its duties under the Act, other than those referred to in section 5.43.

Section 5.46(2) of the Act requires the local government to review its Delegations at least once every financial year.

The purpose of this review is to consider the operational effectiveness of the current delegations, whether they remain relevant and appropriate and whether legislative amendments or organisational changes necessitate any revisions to the text.

Comment

There are a range of powers and duties delegated to the CEO in accordance with the powers provided by Sections 5.42(1)(a) and (b) of the Act. The Delegations were forwarded to the relevant officers from each business unit who reviewed the appropriateness of the existing Delegations and if there was a need for any additional delegations.



No Changes

As a result of this review, the delegations listed below and at **Attachment (a)** have no changes, therefore no explanatory notes have been provided.

-	
DC102	Community Funding Program
DC115	Granting Fee Waiver – City Reserves and Facilities
DC374	Appoint Authorised Officers for the purposes of the <i>Building</i>
	Act 2011
DC376	Infringement Notices under the Building Regulations 2012
DC401	Graffiti Vandalism Act – Local Government Functions
DC511	Partial Closure of a Thoroughfare for Repair or Maintenance
DC601	Preparation of Long Term Financial Plan, Annual Budget &
	Annual Financial Report
DC602	Authority to Make Payments from the Municipal and Trust
	Funds
DC603	Investment of Surplus Funds
DC607	Acceptance of Tenders/E-Quotes/Common Use Agreements
DC607B	Non Acceptance of Tenders
DC608	Acceptance of Contract Variations Relating to Tenders
	Approved by Council
DC612	Disposal of Surplus Property
DC616	Write-off Debts
DC642	Appointment of Acting CEO
DC664	Dogs – Local Government Functions
DC665	Cats – Local Government Functions
DC677	Bush Fires Act 1954 – Local Government Functions
DC678	Appointment of Authorised Officers
DC679	Administer the City's Local Law
DC684	Sealed Documents
DC685	Inviting Tenders or Expressions of Interest
DC686	Granting Fee Concessions – Development Applications
DC690	Town Planning Scheme 6
DC702	Granting Fee Waiver – Collier Park Golf Course
DC703	Minor Amendments to Delegations Register and Policies

Major Changes

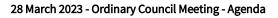
As a result of this review, the delegations listed below and at **Attachment (b)** have major changes to the content, therefore explanatory notes have been provided:

DC370	Approve or refuse Granting of a Building Permit
DC371	Approve or Refuse Granting of a Demolition Permit
DC372	Grant, or Refuse to Grant Occupancy Permits or Building Approval Certificates
DC373	Approve or refuse an Extension of the Duration for Occupancy Permits or
	Building Approval Certificates
DC375	Issue or Revoke Building Orders

The abovementioned Council Delegations have been amended to extend the delegation to the position of Assistant Building Surveyor.

DC609 Leases

The name of this delegation has been amended from Leases and Licences to Leases. All reference to issuing a licence has been removed from the delegation.





10.5.4 Annual Review of Council Delegations

Granting a lease is considered to be disposal of property to which Section 3.58 of the *Local Government Act 1995* (the Act) applies. Granting a licence is not a disposal of property, therefore Section 3.58 of the Act does not apply. The CEO has the power to issue a licence in accordance with Section 5.41 – Functions of the CEO – 'manage the day to day operations of a local government' of the Act and section 1.7 Overriding power to hire and agree, of the City of South Perth Public Places and Local Government Property Local Law 2011.

Consultation

Consultation has occurred with officers of the relevant business units.

Policy and Legislative Implications

Section 5.46(2) of the Act requires all delegations to be reviewed at least once each financial year.

Financial Implications

Nil.

Key Risks and Considerations

Risk Event Outcome	Legislative Breach
	Refers to failure to comply with statutory obligations in the manner in which the City, its officers and Elected Members conduct its business and make its decisions and determinations. This embraces the full gamut of legal, ethical and social obligations and responsibilities across all service areas and decision making bodies within the collective organisation
Risk rating	Low
Mitigation and actions	Annual reviews in place

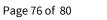
Strategic Implications

This matter relates to the following Strategic Direction identified within Council's <u>Strategic</u> <u>Community Plan 2021-2031</u>:

Strategic Direction:	Leadership
Aspiration:	A local government that is receptive and proactive in meeting
	the needs of our community
Outcome:	4.3 Good governance
Strategy:	4.3.1 Foster effective governance with honesty and integrity and
	quality decision making to deliver community priorities

Attachments

10.5.4 (a):	No Changes
10.5.4 (b):	Major Changes





11. APPLICATIONS FOR LEAVE OF ABSENCE

12. MOTIONS OF WHICH PREVIOUS NOTICE HAS BEEN GIVEN

Nil.

13. QUESTIONS FROM MEMBERS

13.1 RESPONSE TO PREVIOUS QUESTIONS FROM MEMBERS TAKEN ON NOTICE

Responses to questions from members taken on notice at the February 2023 Ordinary Council Meeting can be found in the Appendix of this Agenda.

13.2 QUESTIONS FROM MEMBERS: 28 MARCH 2023

14. NEW BUSINESS OF AN URGENT NATURE INTRODUCED BY DECISION OF MEETING



15. MEETING CLOSED TO THE PUBLIC

The Chief Executive Officer advises that there are matters for discussion on the Agenda for which the meeting may be closed to the public, in accordance with section 5.23(2) of the *Local Government Act 1995*.

15.1 MATTERS FOR WHICH THE MEETING MAY BE CLOSED

Officer Recommendation

That the following Agenda Items be considered in closed session, in accordance with s5.23(2) of the *Local Government Act 1995*:

- 15.1.1 Councillor Code of Conduct Matter 1
- 15.1.2 Councillor Code of Conduct Matter 2
- 15.1.3 Information Systems Audit (External) Report

15.1.1 Councillor Code of Conduct - Matter 1

This item is considered confidential in accordance with section 5.23(2)(b) of the Local Government Act 1995 as it contains information relating to "the personal affairs of any person"

File Ref:	D-22-60714
Author(s):	Mike Bradford, Chief Executive Officer
Reporting Officer(s):	Mike Bradford, Chief Executive Officer

15.1.2 Councillor Code of Conduct - Matter 2

This item is considered confidential in accordance with section 5.23(2)(b) of the Local Government Act 1995 as it contains information relating to "the personal affairs of any person"

File Ref:	D-23-5739
Author(s):	Mike Bradford, Chief Executive Officer
Reporting Officer(s):	Garry Adams, Director Corporate Services

15.1.3 Information Systems Audit (External) Report

This item is considered confidential in accordance with section 5.23(2)(f)(ii) of the Local Government Act 1995 as it contains information relating to "a matter that if disclosed, could be reasonably expected to endanger the security of the local governments property"

File Ref:	D-23-11324
Author(s):	Garry Adams, Director Corporate Services
Reporting Officer(s):	Garry Adams, Director Corporate Services

16. CLOSURE



APPENDIX

13.1 QUESTIONS FROM MEMBERS taken on notice OCM 28 February 2022

Councillor Stephen Russell		Response provided by Garry Adams – Director Corporate Services		
1.	When the City take questions on notice at the Agenda Briefing, the responses are given to Council in the memo and therefore the public don't get to see the responses because only the Agenda Briefing Note is attached to the OCM Agenda, is there any way and considering any kind of confidential questions, is there any way that those responses can be made public?	The responses to the questions taken on notice will be made available to the public on the Council meetings page of the website next to the Agenda Briefing heading.		



Councillor Glenn Cridland		Response provided by Anita Amprimo – Director Infrastructure Services			
1. What was the level of that allowance (for Councillor members of the Rivers Regional Council)?		The Member Sitting Fees for Rivers Regional Council is:			
			ITEM	NOTE	FEES AND ALLOWANCES
	(Councillors Annual Meeting Attendance Fee	12	\$7,725 ea	
	(Chairman's Annual Meeting Attendance Fee	12	\$10,300	
		Chairman's Allowance	12	\$10,300	
		I	Deputy Chairman's Allowance	12	\$2,575
		Deputy Councillors Fee	12	\$200 per meeting	
		Loo The	her allowances include travel allowance cal Government (WA) Officers Award. e information above was taken from the 23 Budget.		

